

Alpine Resorts Winter Access

Kosciuszko National Park



© 2018 State of NSW and Office of Environment and Heritage

With the exception of photographs, the State of NSW and Office of Environment and Heritage are pleased to allow this material to be reproduced in whole or in part for educational and non-commercial use, provided the meaning is unchanged and its source, publisher and authorship are acknowledged. Specific permission is required for the reproduction of photographs.

The Office of Environment and Heritage (OEH) has compiled this report in good faith, exercising all due care and attention. No representation is made about the accuracy, completeness or suitability of the information in this publication for any particular purpose. OEH shall not be liable for any damage which may occur to any person or organisation taking action or not on the basis of this publication. Readers should seek appropriate advice when applying the information to their specific needs.

All content in this publication is owned by OEH and is protected by Crown Copyright, unless credited otherwise. It is licensed under the <u>Creative Commons Attribution 4.0 International (CC BY 4.0)</u>, subject to the exemptions contained in the licence. The legal code for the licence is available at <u>Creative Commons</u>.

OEH asserts the right to be attributed as author of the original material in the following manner: © State of New South Wales and Office of Environment and Heritage 2018.

Cover photograph: Perisher Valley landscape view to Coss Country Centre in winter, Kosciuszko National Park (Photo: John Spencer/OEH)

Published by:

Office of Environment and Heritage 59 Goulburn Street, Sydney NSW 2000 PO Box A290, Sydney South NSW 1232 Phone: +61 2 9995 5000 (switchboard)

Phone: 1300 361 967 (OEH and national parks enquiries) TTY users: phone 133 677, then ask for 1300 361 967

Speak and listen users: phone 1300 555 727, then ask for 1300 361 967

Email: <u>info@environment.nsw.gov.au</u> Website: <u>www.environment.nsw.gov.au</u>

Report pollution and environmental incidents Environment Line: 131 555 (NSW only) or info@environment.nsw.gov.au See also www.environment.nsw.gov.au

ISBN 978-1-925753-66-0 OEH 2018/ 0251 May 2018

Find out more about your environment at:

www.environment.nsw.gov.au

Contents

Introduction	1
Vehicle access to Kosciuszko National Park	1
Road closures	1
Resort roads	1
Resort parking	2
Day parking	2
Overnight parking	2
Temporary vehicle parking	2
Vehicle access and parking permits	3
Resort Management Vehicles (RMV)	3
Lodge Parking Permits (LPP)	3
Contractor permits	3
Oversnow vehicles	4
Use of oversnow vehicles	4
Oversnow vehicle registration	4
Oversnow vehicle operator licence	5
Approved areas of operation	5
Oversnow vehicle routes and parking	6
Oversnow vehicle safety	6
Winch cat operations	6
Speed limits	6
Trailers	6
Fees	7
Further information	7
Service NSW - Cooma	7
Roads and Maritime Services (RMS)	7
National Parks and Wildlife Service (NPWS)	7
Appendix A: Village maps	8
Appendix B: Road status and signage	9

Introduction

National Parks and Wildlife Service (NPWS) is responsible for the care, control and management of access, parking and oversnow vehicle use within Kosciuszko National Park. The following procedures for the use of parking areas and oversnow vehicles have been adopted to assist with the safe and smooth operation of the ski resorts.

Vehicle access to Kosciuszko National Park

All vehicles entering the resort areas within Kosciuszko National Park must display a valid park entry pass.

Road closures

The following roads are closed from June long weekend to October long weekend ('the winter period').

- Kosciuszko Road between Perisher Valley and Charlotte Pass
- Link Road between Smiggin Holes and the Guthega Road
- Kings Cross Road between Mt Selwyn and Cabramurra
- Cabramurra Road (KNP 5) between Cabramurra and Khancoban turn-off

These closures are subject to snow conditions and arrangements between the Roads and Maritime Services (RMS), NPWS and ski resort operators.

Road closures are put in place by RMS road occupancy licences, which prevent access by the public but allow controlled access for key stakeholders.

Resort roads

Perisher Range resorts

Perisher Valley and Guthega in-resort roads will be regarded as closed to all traffic other than oversnow vehicles for the winter period. NPWS may adjust the road status based on snow conditions to permit entry to certain authorised vehicles (including wheeled vehicles). The four road status conditions (A to D) are detailed in Appendix B.

Smiggin Holes in-resort roads will be cleared as required to allow wheeled vehicle access.

Thredbo

Thredbo village roads will be cleared of snow as required. Public access to the resort and parking in designated lodge car parks is allowed, provided it is in accordance with all signage and/or instructions.

Charlotte Pass

Charlotte Pass Village is snowbound in winter and only authorised oversnow vehicles will be permitted to access at the discretion of the resort operator and RMS.

Resort parking

Day parking

Perisher Valley and Smiggin Holes

Ski resort staff direct the parking of vehicles within daytime public car parks in accordance with parking arrangements agreed with NPWS. Infringements will be issued to vehicles obstructing traffic or parked contrary to instructions or signage.

Parking is not permitted in daytime public car parks during the winter period between 12am and 7am. This is to allow snow clearing operations in the car parks and on roads.

Overnight parking

Perisher Valley and Smiggin Holes

There is no overnight public parking at Perisher Valley or Smiggin Holes during the winter period.

A limited number of authorised parking bays are available to lessees and operators in the authorised parking bays at Perisher Valley and Smiggin Holes. Priority for allocation is reviewed yearly and based on the approved onsite parking available at each premise and the following criteria.

- 1. resort management
- 2. hotels
- 3. commercial lodges
- 4. ski clubs and apartments with a resident manager, offering catering, and number of beds.

NPWS will lock each parking bay until the allocated occupier has completed the application process and paid all fees. Occupiers are responsible for security of their authorised parking bays over the winter period.

Guthega, Thredbo and Selwyn Snowfields

Overnight parking is permitted in the designated overnight car parks in Thredbo, Guthega and Selwyn Snowfields. Vehicle-based camping is not permitted.

Temporary vehicle parking

Vehicle parking for temporary periods, including overnight, may be authorised on a limited basis. Applications will be assessed on merit and are subject to availability of space. These may include disabled vehicle parking, contractors undertaking emergency repairs and visiting performers.

Perisher Valley, Smiggin Holes and Guthega

For temporary parking contact NPWS Perisher office on 02 6457 4444.

Selwyn Snowfields

For temporary parking contact Selwyn Snowfields ski resort on 02 6454 9488.

Thredbo

For temporary parking requirements contact Thredbo ski resort on 02 6459 4100.

Vehicle access and parking permits

Resort Management Vehicles (RMV)

NPWS will issue and RMV permit to authorise lodge management 4WD vehicles to park overnight in an allocated parking bay. This will also allow access to lodges for guest services and business management purposes when there is insufficient snow to operate an oversnow vehicle. RMV permits are issued following approval of an application and payment of a fee.

RMV access is only permitted when conditions allow and **Road Status B**, **C or D** is in place (see Appendix B). RMV permits must be prominently displayed inside the vehicle.

Lodge Parking Permits (LPP)

Lodge Parking Permits allow managers to park staff and guests of their lodge when road conditions are suitable (Road Status D). The number of LPP issued has been determined by NPWS based on the available hardstand area at the premise and the Australian Standard for car parking.

Contractor permits

Contractor permits allow access to premises to undertake repairs and maintenance following approval of an application and payment of a fee. The permit allows parking and access to premises using a wheeled vehicle (4WD only) for the period that work is being undertaken.

Contractor access is permitted for business purposes only when **Road Status B**, **C or D** is in place. Contractor permits must be prominently displayed inside the vehicle.









Oversnow vehicles

An oversnow vehicle is defined as 'a vehicle specifically designed to be driven over snow and/or capable of driving over snow'. This includes snowmobiles, snowcats, all-terrain vehicles (Argos, quad bikes, vehicles fitted with rubber track system) and snow grooming machinery.

4WD vehicles are not regarded as oversnow vehicles and are not permitted on oversnow vehicle routes unless granted authorisation and Road Status B, C or D is in place.

Carrying of passengers on oversnow vehicles must comply with machine specifications.

Use of oversnow vehicles

Within Kosciuszko National Park, the use of oversnow vehicles shall be limited to the safe and efficient functioning of ski resort business. Oversnow vehicles are registered and approved to operate in strictly limited areas. Away from resort areas, oversnow vehicles may only be used for official park management, Snowy Hydro Limited energy services and search and rescue operations.

Recreational use of oversnow vehicles is **not permitted** in Kosciuszko National Park

The registered owner of the oversnow vehicle is responsible for ensuring all operators are licensed and aware of all regulations, policies and procedures pertaining to oversnow vehicles.

Oversnow vehicle registration

All oversnow vehicles must be registered with both NPWS and RMS. NPWS will issue oversnow vehicle registrations following approval of the application process and payment of a fee.

NPWS registration stickers **must** be prominently displayed on the front cowling of the vehicle. Old registration stickers **must** be removed.

Unregistered oversnow vehicles within Kosciuszko National Park may be fined and/or removed by NPWS unless they are stored within the appropriate premise lease area.

Oversnow vehicles must be registered in the names of the respective lessees and licensees, contractor or emergency services authorities. Their use will be restricted to business management purposes consistent with the legislation and any applicable lease/licence, and NPWS policy.

The number of oversnow vehicles registered for any one operation will be determined by:

- 1. Demonstrated vehicle need (associated with the management/operation of a lease, licence, sub-lease or sub-licence, or trade or business conducted within the park).
- 2. Satisfactory proof that existing licensed vehicles do not provide an adequate service.
- 3. Lease conditions.
- 4. Distance to the operational centre of the relevant resort area.

Only licensed commercial oversnow transport shall be permitted to charge a fee for the oversnow transport of persons, freight, garbage, and luggage.

All other persons and organisations that do not fall within the above categories will not be permitted to register oversnow vehicles for use in the park. Oversnow transport for these persons is available from the licensed commercial oversnow transport operator and/or an appropriate commercial or ski club lodges.

Oversnow vehicle operator licence

Every person using an oversnow vehicle must hold a current motor vehicle driver licence and an NPWS oversnow vehicle operator licence. Provisional car licences are permitted and **P** plates must be displayed. Learner licences are not acceptable.

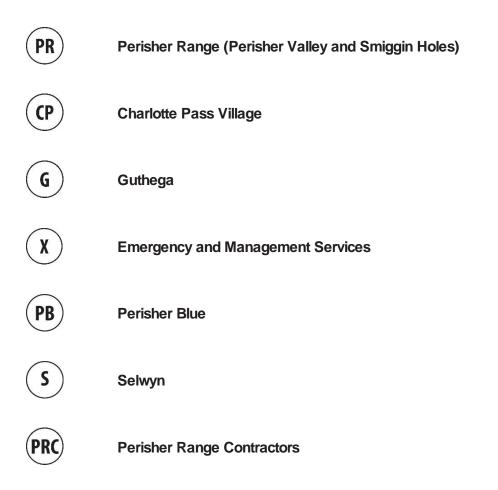
The NPWS oversnow vehicle operator licence shall become invalid should the motor vehicle driver licence expire or be cancelled.

NPWS will issue an oversnow vehicle operator licence following approval of a completed application form and payment of a fee. A written authority from the applicant's employer, stating the need to obtain a licence for business operations, and the type of vehicle(s) to be operated.

Both the oversnow vehicle operator licence and motor vehicle driver licence must be carried at all times when operating an oversnow vehicle.

Approved areas of operation

Oversnow vehicles must only be operated in areas as approved, and indicated by the registration sticker, as follows:



Oversnow vehicle routes and parking

Oversnow vehicles must travel on designated oversnow routes, including between Perisher Valley and Smiggin Holes.

Areas have been set aside for snowmobile parking in Perisher Valley, Smiggin Holes, and Guthega (refer to maps in Appendix A). During the winter period, all oversnow vehicles must be parked within these designated parking areas or within the appropriate premise lease.

Outside the winter period, oversnow vehicles need to be removed from Kosciuszko National Park or stored within the appropriate premise lease.

Oversnow vehicles that do not comply with the above may be fined and/or removed by NPWS.

Oversnow vehicle safety

Oversnow vehicles are hazardous to both operators and pedestrians and skiers. To minimise the risk of harm or injury, NPWS advise that:

- 1. The number of passengers must be consistent with the manufacturer's requirements.
- 2. The owner of the oversnow vehicle(s) must satisfy themselves that any operator who uses the vehicle is competent in its use.
- 3. The use of Australian Standard motorcycle helmets for all occupants riding on open oversnow vehicles such as snowmobiles, quad bikes and all-terrain vehicles is recommended.

Winch cat operations

Winch cat operations are undertaken in the ski resort in areas where oversnow vehicle use is restricted to official park management and authorised vehicles only. All oversnow vehicle and snowmobile operators need to be aware of the possibility of winch cat and winching operations occurring and the extreme dangers involved being in and around these operations.

Being near a winch cat or the winch rope during winching operations could cause death.

Speed limits

In the Perisher Range Resorts area, the following maximum speed limits apply:

20 km/h The pedestrian and oversnow vehicle shared zone around the Ski Tube

building and Perisher Valley car park.

30 km/h All other oversnow routes and designated roads in Perisher Valley, Smiggin

Holes and Charlotte Pass.

60 km/h The oversnow route from Perisher Gap to Charlotte Pass.

Trailers

Trailers pulled behind oversnow vehicles may be either wheeled, tracked or skied, and must comply with RMS regulations and specifications. All items/loads in trailers must be adequately secured and/or covered.

It is an offence to transport passengers in trailers under the Australian Road Rules.

Fees

Oversnow vehicle operator licence \$15 per person per season

Snowmobile registration \$80 per machine per season

Larger oversnow machine registration \$100 per machine per season

Resort Management Vehicle Permit \$50 per permit

Lodge Parking Permits no charge

Contractor Permit \$15 per permit Replacement registration stickers \$20 per sticker

Re-registration of the same vehicle \$20 per re-registration

Replacement of Parking Permit \$15

Further information

Service NSW - Cooma

Cooma Registry 125 Sharp Street Cooma NSW 2630

Email: info@servicensw.gov.au

Phone: 13 77 88

Roads and Maritime Services (RMS)

Phone: 13 22 13

Web: www.rms.nsw.gov.au

For vehicle standards contact RMS Technical Enquiries on 1300 137 302

National Parks and Wildlife Service (NPWS)

9914 Kosciuszko Road

PO Box 41

Perisher Valley NSW 2624

Phone: 02 6457 4444 Fax: 02 6457 4455

Email: perisher@environment.nsw.gov.au

Web: www.environment.nsw.gov.au/alpineresorts/kosciuszkonpresortswinteraccess

Appendix A: Village maps

Barrakee North Perisher T-Bar Peer Gynt Trissana Perisher Creek Interceptor Quad Chair Sydney \$ 1 Lampada () Kalymar Hus-Ski Christina Orana Pretty Valley Double Chair Fjellheim anglauf Beachcombers Canberra Alpine Flame Kosciuszko Snow Revellers Oversnow route to n Robin Pl Smiggin Holes Cooma Dulmison at Edelweiss Dianella Illabunda Alexandra Technology Mirrabooka Tube Town Merriment Ku-Ring-Gai Sundeck Michell T.Bar Alpine Ski Patrol Church Karralika Perisher Car Park Perisher Perisher Skitube Fire & Rescue Perisher Quad Express Chair .0 Ambulance Station Perisher Catholic Church Waste Transfer The Man From Kościuszko Rd Astelia (Brown Block) Caledenia (Green Block) Pirnelia (Blue Block) Eremo® The Stables Corroboree Waratah Gunyah Kahane Shelter Matternorn Sonnenhof Chalets ang @ 1750 Aurora Sonowgums Australian Barina Milpara Avalanche CSIRO Billy Button Pl Tarrawonga Jean Narraburra Warrugang Maranatha Oldina Mawabu ora louis Parrawa 📁 Geebung Highway Alpine Wirruna 🖓 Swagman Chalet RAN 1 Rugby UAC Ben Bullen South Perisher

Perisher Valley

Village Map

Accommodation

Alexandra	F3	Ski Patrol	G4
Alpenhof	H3		13
Astelia (Brown Block)	H4	•	12
Aurora	12	South Perisher	J1
Australian Golf Club	H4	The Stables	H4
Avalanche	14	Sundeck	F3
Barina Milpara	14	Sundowner	14
Barrakee	А3	Swagman Chalet	J4
Beachcombers	E3	Sydney	D2
Ben Bullen	J1	Tambaroora	13
Boonoona	12	Tarrawonga	14
Caledenia (Green Block)	H4	Technology	F2
Canberra Alpine	E3	Telemark	F3
Chalets @ 1750	13	Trissana	B2
Chez Jean	14	, , , , , , , , , , , , , , , , , , , ,	J1
Christina	E2		14
Cooma	E2		15
Corroboree	H3		H4
Cowra	J2	3	12
Cronulla	F2		J1
CSIRO	15	•	J2
Dianella	F3		D3 J1
Dulmison	E3	Yeti	JT
Edelweiss	F2 H3		
The Eiger Eremo	пз Н4	Resort Services,	
Fjellheim	E2	Restaurants & Bars	
Geebung	J1	Alaine Church	Ca
Gunyah	H4	,	G3 G5
Highway Alpine	J2		G5 G5
Hus-Ski	E2		H3
Illabunda	F3	The White Spider Restaurant	
Kahane	H2	Fire and Rescue	G5
Kalymaro	D2	,	H4
Kandahar	F2	Restaurant, Lounge, Bar	
Karralika	F2	Marritz - M <i>arritz Bar and Restaurant</i>	H4
Kiandra	13	Nordic Shelter	H5
Kooloora	14	NPWS -	G4
Kosciuszko Snow Revellers	E2	Information, cross country ski lessons and hire, snowshoe hire	
Kunapipi	J2	,	G3
Ku-Ring-Gai	F3	Ticket Sales, Lessons, Snowy Day	00
Lampada	D2	Care, Restaurants, Bars, Equipment Sales and Hire, Tuning, Food Court,	
Langlauf	E2	Cafes, Gifts	
The Man from Snowy River	H4		G3
Maranatha	I1	Base 1720m Restaurant & Bar, The Pub Family Food Court	
Marritz	H4	•	G4
Matterhorn	H3	Ticket Sales, Police, Doctor,	
Mawabu	13	Pharmacy, Supermarket, Post Office, Cafes, Gifts, Oversnow Services,	
Merriment	F3	Charlotte Pass Transfer	
Mirrabooka	F3		H4
Mulubinba Munjarra	14 11	The Loft Bar, Stables Restaurant Sundeck Hotel -	F3
Narraburra	14	Restaurant, Bar	13
Oldina	12	Waste Transfer Station	H5
Orana	E3		
Parrawa	13		
Peer Gynt	В3		
Perisher Centre	G3		
Perisher Creek	В3	Cleared Road	
Perisher Huette	12	Oversnow Route	
Perisher Manor	G3	Resorts Lifts Snowshoe Trail	
Perisher Skitube Terminal	G3	Snowsnoe Trail Cross Country Ski Trail	
Perisher Valley Hotel	G3	Oversnow Vehicle Day Parking	
Pimelia (Blue Block)	H5	Oversnow Vehicle Overnight Park	king
Redwood	В3	<u>-</u>	
Rock Creek	НЗ	Oversnow routes subject	
Royal Australian Navy (RAN)	J1	to snow conditions	
Rugby	J1		

A Captain Cook J-Bar Gunuma Wattle Lodge Smiggin Holes Car Park Willow Lodge Burke T-Bar Windarra The Lodge Wild Heidi's Spitze **IMBAC** Moerlina Link T-Bar Smiggins Snowline Ski Centre Clancy Alpine Smiggins Hotel Smugglers **Snowy Gums** Illawarra Muniong Royal Coachman Lodge 21 Illoura Corroborse Ray Caloola Pipers PI Smiggins Chalet Lions Lair Southern Lodge Cross Snow Country Kosciuszko Rd Spruce Lodge Apex Chalet Numbananga

Smiggin Holes

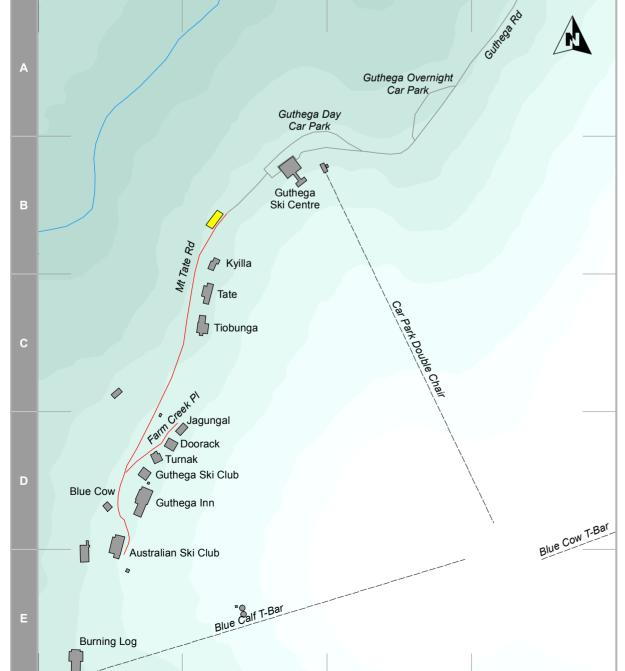
Village Map

Accommodation

Apex Chalet D1 Caloola D2 Clancy Alpine C4 Gunuma B4 Heidi's C3 Illawarra Alpine D1 Illoura D1 **IMBAC** C4 Lions Lair D3 The Lodge В4 Lodge 21 C3 Lodge 39 D1 C3 Moerlina Muniong D1 Numbananga E2 D3 Royal Coachman Smiggins Chalet D2 Smiggins Hotel C2 Smugglers C1 **Snow Country** D1 Snowy Gums C3 Southern Cross D1 D2 Spruce Lodge Wattle Lodge B3 Wild Spitze C3 Willow Lodge В4

Resort Services, Restaurants & Bars

Smiggins Arcade - Equipment Hire, Lessons, Bistro, Tuning, Gifts	C2
Wattle Lodge - Lift Tickets, Kiosk	ВЗ
Smiggins Hotel - Bibi's Restaurant, Chargrill Bistro, Bar, Cocktail Lounge	C2
Snowy Gums - Cascades Bar	C3
Snowline Ski Centre - Equipment Sales and Hire, Supplies, Gifts	C3



Guthega

B3

Village Map

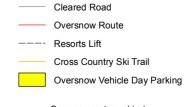
Accommodation

Windarra

Australian Ski Club	D1
Blue Cow	D1
Doorack	D1
Guthega Inn	D1
Guthega Ski Club	D1
Jagungal	D1
Kyilla	B2
Tate	C2
Tiobunga	C2
Turnak	D1

Resort Services, Restaurants & Bars

Burning Log Restaurant	E1
Guthega Inn - Restaurant, Bar	D1
Guthega Ski Centre - Lift Tickets, Equipment Hire	B2



Oversnow routes subject to snow conditions



Appendix B: Road status and signage

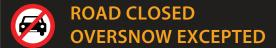
PERISHER RANGE RESORTS ROAD STATUS AND SIGNAGE

STATUS SIGNAGE ACCESS CONDITION

Condition

Sufficient snow to support oversnow traffic





Allowed

Oversnow vehicles, snowmobiles, all-terrain vehicles

No 4WD, 2WD vehicles and motorbikes

Condition

Snow on road, insufficient to support oversnow traffic



Allowed

Authorised vehicles displaying valid NPWS approval Overnight parking for authorised vehicles

No access for general public or lodge guests



Condition

No snow on road Snow forecast in immediate future

Allowed

Authorised vehicles displaying valid NPWS approval Overnight parking for authorised vehicles Daytime parking for lodge guests at designated lodge spaces only

No access for general public



Condition

No snow on road

Allowed

Authorised vehicles displaying valid NPWS approval Overnight parking for authorised vehicles including lodge guests at designated lodge spaces only

No access for general public



