




Murrah Flora Reserves Draft Final Working Plan



Mumbulla, Tanja, Murrah and Bermagui state forests Reserve numbers 187, 188, 189, 190 NSW South Coast Forest Protection Area © 2017 State of NSW, Forestry Corporation of NSW and Office of Environment and Heritage

With the exception of photographs, the State of NSW, Forestry Corporation of NSW and Office of Environment and Heritage are pleased to allow this material to be reproduced in whole or in part for educational and non-commercial use, provided the meaning is unchanged and its source, publisher and authorship are acknowledged. Specific permission is required for the reproduction of photographs.

The Forestry Corporation of NSW (FCNSW) and Office of Environment and Heritage (OEH) has compiled this publication in good faith, exercising all due care and attention. No representation is made about the accuracy, completeness or suitability of the information in this publication for any particular purpose. OEH shall not be liable for any damage which may occur to any person or organisation taking action or not on the basis of this publication. Readers should seek appropriate advice when applying the information to their specific needs.

All content in this publication is owned by OEH and is protected by Crown Copyright, unless credited otherwise. It is licensed under the <u>Creative Commons Attribution 4.0 International (CC BY 4.0)</u>, subject to the exemptions contained in the licence. The legal code for the licence is available at Creative Commons.

OEH and FCNSW asserts the right to be attributed as author of the original material in the following manner:

© State of New South Wales, Forestry Corporation of NSW and Office of Environment and Heritage 2017.

This publication is for discussion and comment only. Publication indicates the proposals are under consideration and are open for public discussion. Provisions in the final working plan may not be the same as those in this draft plan.

Acknowledgments

This plan has been jointly prepared by members of the project steering committee and the Gulaga and Biamanga boards of management, and staff of the NSW National Parks and Wildlife Service (NPWS), Forestry Corporation of NSW and the Department of Primary Industries.

NPWS acknowledges that Murrah Flora Reserves are in the traditional Country of the Djirringanj Yuin (Djuwin) People.

For additional information or any inquiries about the reserves or this plan of management, contact the NPWS Central Area, Far South Coast Region, cnr Graham and Burrawang Streets (PO Box 282), Narooma 2546, or by telephone on 02 4476 0800.

Cover photo: Koala at Wapengo in an area adjoining Murrah Flora Reserves (Photo: John Marsh).

Published by:

Forestry Corporation of NSW and Office of Environment and Heritage

59 Goulburn Street, Sydney NSW 2000

PO Box A290, Sydney South NSW 1232

Phone: +61 2 9995 5000 (switchboard)

Phone: 131 555 (environment information and publications requests)

Phone: 1300 361 967 (national parks, general environmental enquiries, and publications requests)

Fax: +61 2 9995 5999

TTY users: phone 133 677, then ask for 131 555

Speak and listen users: phone 1300 555 727, then ask for 131 555

Email: info@environment.nsw.gov.au
Website: www.environment.nsw.gov.au

ISBN 978-1-76039-622-0

OEH 2016/0762 December 2017

Contents

LIS	of figures	IV
List	of tables	iv
1.	Introduction	1
2.	Governance and partnerships	3
3.	Overarching values of the reserves	3
4.	Description of the reserves	4
	Location	4
	Geography	4
	Geology and soils	5
	Climate	5
	Vegetation	5
	Vertebrate fauna	8
	Utilities and inholdings	9
	Encroachments	9
5.	History and heritage	10
	Aboriginal history and heritage	10
	Forest management history and heritage	11
	Fire history	11
	Other history and heritage	12
6.	Current usage	13
7.	Management	14
	Objectives of management	14
	Adaptive management	14
	Management actions	15
	Koala population	15
	Koala habitat improvement	16
	Cultural values and Aboriginal involvement in land management	17
	Roads and infrastructure	17
	Weeds	18
	Pest animals	18
	Fire Community on go go mont	18
	Community engagement Encroachments	19 20
	EHCIVACHIIICHIS	20

8.	Permissible activities	20
	Activities not permitted	20
	Activities permitted with conditions	20
	Activities permitted without approval or conditions	21
9.	Monitoring, reporting and review	21
	Koala monitoring	21
	Koala habitat monitoring	22
	General monitoring and reporting	22
10.	References	22
App	pendix 1: Native plant list	25
App	pendix 2: Native animal list	42
App	pendix 3: Named vehicle trails, bicycle and horse access, and maintenance of roads and trails	49
App	pendix 4: Works program action list	51
Lis	st of figures	
Figu	ire 1: Location map	2
Figu	re 2: Elements of an adaptive management process for management plans	15
Lis	st of tables	
Tab	le 1: Flora reserves subject to this plan	1
Tab	le 2: Description of component reserves	4
Tab	le 3: Percentages of commonly occurring species in each of the reserves	7

1. Introduction

In 2016 the NSW Government dedicated state forest areas between Bega and Bermagui as flora reserves under the *Forestry Act 2012*. In a unique arrangement, the NSW National Parks and Wildlife Service (NPWS) has been appointed land manager for these reserves.

The primary purpose of this arrangement is to conserve the south coast's last known koala (*Phascolarctos cinereus*) population and extend the protection of a natural and cultural landscape incorporating Biamanga and Gulaga national parks, both of which are Aboriginal owned and managed by a majority Aboriginal owner board of management. Under the Forestry Act, flora reserves must be managed for the preservation of native plants and animals in accordance with a working plan.

This working plan has been prepared in accordance with section 25 of the Forestry Act for the land parcels shown in Table 1 and Figure 1 (collectively referred to as the Murrah Flora Reserves). The four flora reserves total 11,811 hectares.

Table 1 Flora reserves subject to this plan

State forest	Part subject to this plan	Area (ha)
Mumbulla State Forest No. 605	Mumbulla Flora Reserve No. 187	6,146
Tanja State Forest No. 544	Tanja Flora Reserve No. 188	868
Murrah State Forest No. 140	Murrah Flora Reserve No. 189	4,223
Bermagui State Forest No. 142	Bermagui Flora Reserve No. 190	574

Source: NSW Government Gazette

Background information on these parcels has been aggregated from Forestry Corporation of New South Wales (FCNSW) records and consultations, input from the working plan steering committee and NPWS project staff. This information has been used to develop the management objectives and actions outlined in this working plan.

The objectives and actions deliver landscape management that integrates the Murrah Flora Reserves with adjoining land uses. They include basic stewardship activities such as managing roads, pests, weeds, fire, visitor facilities, visitor safety and boundary issues, as well as specific actions to improve koala habitat and promote Aboriginal cultural values and participation.

The plan is couched in the emerging policy and science of the NSW Government's whole-of-government NSW Koala Strategy (on public exhibition at the time of writing). An adaptive approach will be applied so that lessons learnt and information arising can be used to adjust this plan as required.

The working plan will be finalised following consideration of public comment on this draft.

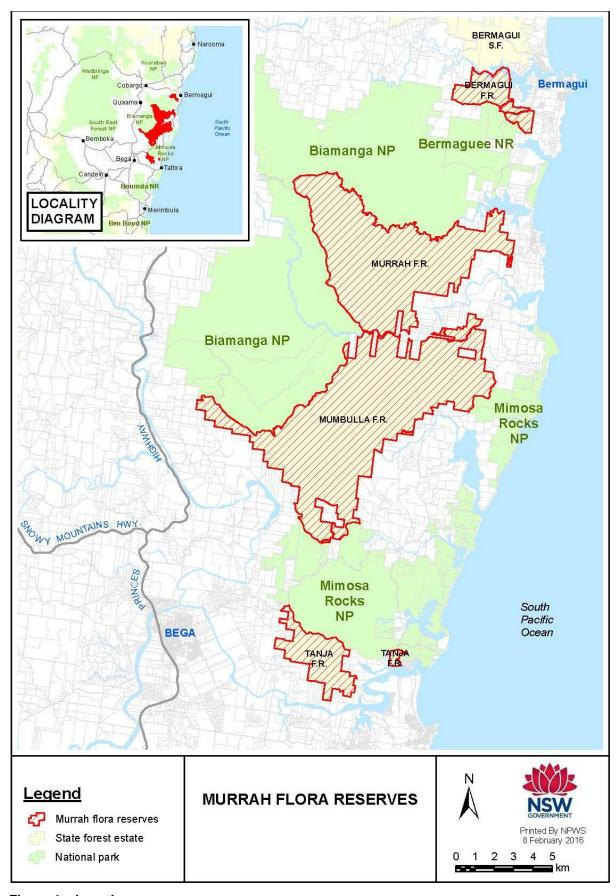


Figure 1 Location map

2. Governance and partnerships

Flora reserves offer similar conservation and public use benefits to those offered through the national park estate managed by NPWS. The dedication of the Murrah Flora Reserves provides important connections between adjoining Aboriginal-owned lands and national park estate held sacred by the traditional owners. It also provides the opportunity to integrate management programs to aid the recovery of the koala population and manage other significant ecological and cultural features valued by the community.

To facilitate this management the Chief Executive, Office of Environment and Heritage (OEH) has been appointed as land manager of the Murrah Flora Reserves by the Minister for Primary Industries under s.57(3) of the Forestry Act. This will enable NPWS (under the direction of the Chief Executive, OEH) to manage the land in accordance with this working plan.

In preparing this plan NPWS has sought neighbour and stakeholder input including FCNSW, NSW Rural Fire Service (RFS), Local Land Services, Crown Lands and other agencies. The boards of management for the Aboriginal-owned Biamanga and Gulaga national parks were engaged and continue to provide essential co-management and partnership advice for the ongoing management of the flora reserves.

The area of the Murrah Flora Reserves directly south of Gugunyal Road (formally Mumbulla Trig Road) is already declared as part of the Biamanga Aboriginal Place. The boards aspire to have the remaining areas of Murrah Flora Reserves recognised for their cultural heritage values under an Aboriginal place declaration, and the Murrah Flora Reserves ultimately added to Biamanga National Park. This plan is written in a way that can be used by NPWS to support this aspiration.

3. Overarching values of the reserves

The Murrah Flora Reserves contain the following overarching values requiring conservation and management.

- Habitat for a range of threatened native plant and animal species. This, along with adjoining forested lands, supports the only koala population known to persist in the coastal forests between the Illawarra and the Victorian border.
- A rich Aboriginal heritage and cultural landscape, including traditional pathways, that are significant to traditional owners and the wider community.
- Coastal lagoon, river and creek catchments with high quality conservation, recreation and aquaculture values.
- Tourism potential from its location in the northern portion of Australia's Coastal Wilderness as designated by the Australian Government's National Landscapes Program (DEE 2016).

These overarching values are broken down in more detail in the following sections. To make the document clear and easy to use, natural and cultural heritage, park use and threats to values are dealt with individually but their interrelationships are recognised.

4. Description of the reserves

Location

The Murrah Flora Reserves are located on the south coast of New South Wales, east of the Princes Highway and west of the Bermagui/Tathra Road, and stretch for over 30 kilometres from Bermagui in the north to near Tathra in the south. Along with the surrounding forested private lands and national park estate, including Bermaguee Nature Reserve, Biamanga National Park and Mimosa Rocks National Park, they form a continuous native forest between the foothills and the coast (see Figure 1).

The Murrah Flora Reserves are made up of the four state forest reserves shown in Figure 1 and described in Table 2 below.

Table 2 Description of component reserves

State forest reserve	Description
Mumbulla Flora Reserve No. 187	15 kilometres north of Tathra, is bounded in part by Murrah Flora Reserve (north), Biamanga National Park (west) and Mimosa Rocks National Park (south). Private land also neighbours parts of the boundary in the south-west, north and east.
Tanja Flora Reserve No. 188	4 kilometres north and north-west of Tathra, immediately south of Mimosa Rocks National Park. It is bordered to the east, south and west by private land. It comprises two disjunct portions, the smaller portion located just west of the Tathra–Bermagui Road. The larger portion lies about 2 kilometres further west.
Murrah Flora Reserve No. 189	10 kilometres south-west of Bermagui and 4 kilometres east of Quaama. It is bounded to the west, north and south by Biamanga National Park and Mumbulla Flora Reserve. Private land neighbours the reserve to the east and south. The Murrah River forms the boundary between Murrah and Mumbulla flora reserves.
Bermagui Flora Reserve No. 190	3 kilometres west of Bermagui. It is bounded in the south by Bermaguee Nature Reserve. To the north, across the Bermagui River, lies Bermagui State Forest. Private property neighbours the western, eastern and parts of the southern boundary.

Geography

The Murrah Flora Reserves are located in the South East Corner Bioregion (IBRA 2012) within a landscape of coastal foothills and ridges. In the east there are some areas of coastal lowland and floodplain associated with the major river systems and estuaries.

Elevations range from over 350 metres above sea level in areas along the western edge of Murrah and Mumbulla flora reserves to the mean high tide mark in the eastern sections closest to the coastline. Tanja and Bermagui reserves are generally lower in elevation than Murrah and Mumbulla flora reserves.

The Murrah Flora Reserves occur in nine catchment areas including (from north to south) Bermagui River, Mangans Creek and Baragoot Lake, Cuttagee Creek and Lake, Murrah River, Bunga Lagoon, Wapengo Creek and Lagoon, Middle Lagoon, Nelsons Creek and Lagoon and the Bega River.

The reserves lie within the administrative regions of the South Coast Forest Protection Area of NSW, South East Region Local Land Services, Merrimans and Bega Local Aboriginal Land Councils, NPWS South Coast Branch, FCNSW Southern Region and Bega Valley Shire Council.

Geology and soils

Government records (AGG 2016) show the dominant geology of the reserves is sedimentary from the Ordovician period, including slate, siltstone, sandstone, shale and greywacke of the Adaminaby Group. Devonian period granites of the Mumbulla Suite group occur as intrusions in association with a number of mountain peaks in the area, including Mumbulla Mountain (Mumbulla Flora Reserve) and Doctor George Mountain (Mumbulla and Tanja flora reserves).

Soils are mostly yellow podosols, moderately shallow and well-drained. The south-west area of Mumbulla Flora Reserve has a mixture of red podosol soils and yellow earths. Very small areas of red earths occur in both Murrah and Mumbulla flora reserves. Small areas of saline soils are associated with the river and estuarine landscapes, particularly in Bermagui Flora Reserve. The steeper slopes are susceptible to erosion if disturbed (Tulau 1997).

Evidence from koala surveys over the past 10 years (DECCW 2010; OEH 2016b) suggests the most important koala habitat occurs on sedimentary, rather than granitic geology.

Climate

Bureau of Meteorology summaries for the period 1961–1998 from the Merimbula Airport automatic weather station (AWS) show the mean maximum temperature was 24.6°C in January and the mean minimum temperature was 4.4°C in July. The mean annual rainfall was 829 millimetres, the wettest month being March and the driest July (BOM 2016).

Summaries for the period since 1998 (when the recording process changed) show the mean maximum temperature as 24.7°C in January and the mean minimum temperature as 4.2°C in July. The mean annual rainfall is 767 millimetres, the wettest month being February and the driest August. While mean temperatures have not changed significantly, it appears there is an overall reduction in mean annual rainfall since 1998 (BOM 2016).

Being inland it is expected that the Murrah Flora Reserves' climate differs slightly from that of coastal Merimbula. For example, the reserves' foothill environments are likely to be warmer during the day in summer and cooler overnight in winter.

The working plan uses Merimbula AWS data instead of Bega AWS as Merimbula affords a closer (but probably cooler) climatic representation of the reserves.

Based on long-term (1910–2011) observations, temperatures in the South East and Tablelands Region have been increasing since about 1960, with higher temperatures experienced in recent decades. The region currently experiences considerable rainfall variability across the region and from year-to-year, and this variability is also reflected in the projections. Current predictions are that soon (i.e. by 2039) the region will experience an increase in temperatures, a decrease in spring and winter rainfall and an increase in fire weather (OEH 2016c).

Vegetation

Forest types

Vegetation mapping undertaken by the then Forestry Commission of NSW using forest type classifications developed by Baur (1965) indicated that the predominant forest types in the Murrah Flora Reserves were the yellow stringybark, yellow stringybark – gum, coastal stringybark, silvertop ash and silvertop ash – stringybark groups.

Vegetation mapping based on floristic assemblages and their relationship with land cover pattern, substrate, climatic and terrain variables was subsequently undertaken by Keith and

Bedward (1999)¹ for the Comprehensive Regional Assessment Process. The predominant communities mapped in the Murrah Flora Reserves were:

- Type 32: coastal dry shrub forest
- Type 34: coastal gully shrub forest
- Type 13: hinterland wet fern forest
- Type 47: Eden dry shrub forest
- Type 48: Mumbulla dry shrub forest
- Type 6: coastal warm temperate rainforest.

Threatened ecological communities

In 2016 an assessment was undertaken in the coastal Crown forest estate on a subset of threatened ecological communities (TECs) listed under the *Threatened Species Conservation Act 1995*. Coastal Saltmarsh, Swamp Oak Floodplain Forest and River-flat Eucalypt Forest TECs are assessed as occurring in low lying areas of the reserves.

It is possible that small patches of TECs not part of the assessment, such as Freshwater Wetlands on Coastal Floodplains, could occur in the reserves.

Forest condition

Records show that most accessible areas of the Murrah Flora Reserves have been previously harvested (FCNSW 2016). Agency staff and contractors working on koala surveys (1996–98, 2007–09 and 2012–14) observe that in many areas few senescent or hollow-bearing trees remain. They also observe that intensively harvested and impacted areas appear to have an altered mix of tree species, with less of the slower-growing species, such as woollybutt (*Eucalyptus longifolia*) and ironbark (*E. tricarpa*) and more of the rapidly growing species that favour disturbance, such as black she-oak (*Allocasuarina littoralis*), silvertop ash (*E. sieberi*) and yellow stringybark (*E. muelleriana*).

Mid storey structure and composition varies across the reserves, with a key management issue being the extent of black she-oak regrowth and other disturbance-generated tree and shrub species. These contribute to increased vertical fuel loads and prevent germination and regeneration of preferred koala species, particularly woollybutt.

In areas where less disturbance has occurred, the ridges and slopes are usually more open, with ground cover dominated by grasses and forbs.

Forest condition or 'health' is a complex issue and monitoring of this and its interaction with the conservation programs planned for the reserves is an objective of this working plan.

Tree species

The koala survey undertaken in 2012–14 (OEH 2016b) assessed 456 grid sites at 500-metre intervals across the Murrah Flora Reserves. These provided detailed information on the distribution and abundance of tree species, with the relative proportions of commonly occurring trees provided in Table 3 below.

¹ Enhanced by Beukers and Miles (2006) in surrounding national parks and near coastal strip.

 Table 3
 Percentages of commonly occurring species in each of the reserves

Tree s	Tree species			Flora reserve name				
Botanical name	Common name	Bermagui	Murrah	Mumbulla	Tanja			
Eucalyptus muelleriana	Yellow stringybark	13%	20%	16%	35%			
Allocasuarina littoralis	Black she-oak	6%	17%	13%	4%			
Eucalyptus sieberi	Silvertop ash	7%	11%	16%	2%			
Eucalyptus longifolia	Woollybutt	16%	10%	11%	14%			
Eucalyptus globoidea	White stringybark	9%	6%	9%	1%			
Angophora floribunda	Rough-barked applebox	4%	5%	4%	4%			
Eucalyptus agglomerata	Blue-leaved stringybark	3%	6%	2%	4%			
Eucalyptus tricarpa	Red ironbark	3%	3%	3%	3%			
Eucalyptus bosistoana	Coast grey box	6%	1%	3%	9%			
Corymbia maculata	Spotted gum	11%	1%	0%	0%			
Acacia falciformis	Broad-leaved hickory	0%	4%	2%	7%			
Eucalyptus cypellocarpa	Monkey gum	4%	4%	1%	3%			
Backhousia myrtifolia	Cinnamon myrtle	4%	1%	1%	0%			
Corymbia gummifera	Red bloodwood	5%	0%	0%	0%			
Percentage of total trees	91%	86%	86%	86%				

^{*}Note: rarer tree species not included, only common ones; thus totals do not add to 100%.

Of these common species, yellow stringybark, woollybutt and black she-oak occur throughout the reserves. White stringybark is also widespread, but has a more localised distribution in the Murrah Flora Reserves (occurring more in the eastern parts) and Tanja Flora Reserve (occurring more in the western parts).

Due to disturbance, silvertop ash often occurs in extensive single-species stands in various parts of Mumbulla Flora Reserve, contributing to the relatively high proportion of this tree recorded across this reserve. Koalas rarely utilise silvertop ash within these extensive single-species stands, however they routinely use silvertop ash in areas of high eucalypt diversity.

Other common tree species include monkey gum, which occurs throughout the reserves, generally in gullies and moister south-facing slopes. Coast grey box has a higher proportion in Tanja Flora Reserve than elsewhere. Spotted gum (*Corymbia maculata*) occurs in small patches along the eastern fringe of Bermagui, Tanja and Murrah flora reserves.

Of these eucalypts, woollybutt, white stringybark and monkey gum are most preferred by koalas (OEH 2016b) in the study area.

Rainforest also occurs in the larger gullies throughout the reserves. This community often merges into wetter eucalypt forest types that also generally have an understory of shrubs, vines and herbaceous ground covers. These areas were not directly impacted by previous harvesting and may include remnants of Dry Rainforest of the South East Forests TEC.

A native plant list showing species recorded in the reserves is provided at Appendix 1, sourced from NSW BioNet, Atlas of NSW Wildlife (OEH 2016a).

Threatened native plants

Three threatened plants are recorded as occurring in the reserves. They are narrow-leafed wilsonia (*Wilsonia backhousei*), Bega wattle (*Acacia georgensis*) and chef's cap correa

(*Correa baeuerlenii*). Narrow-leafed wilsonia is at its southern limit of distribution in New South Wales and is listed as vulnerable under the Threatened Species Conservation Act. Bega wattle and chef's cap correa occur across a similar range and are listed as vulnerable under both the Threatened Species Conservation Act and the Commonwealth *Environment Protection and Biodiversity Conservation Act 1999*.

Vertebrate fauna

Overall there are 175 animal species recorded in the Murrah Flora Reserves (Appendix 2). Of these 29 are listed as threatened under the Threatened Species Conservation Act and/or the Environment Protection and Biodiversity Conservation Act. This list includes 10 mammals, such as the koala, long-nosed potoroo (*Potorous tridactylus*), greater glider (*Petauroides volans*) and spotted-tailed quoll (*Dasyurus maculatus*), and 13 birds including the regent honeyeater (*Anthochaera phrygia*). Four other birds recorded in the Murrah Flora Reserves are listed under Commonwealth bilateral migratory bird agreements. Three threatened frog species have been recorded, including the stuttering frog (*Mixophyes balbus*) and green and golden bell frog (*Litoria aurea*). These species may no longer persist due to the spread and effects of the *Chytrid* fungus.

Koala

The koala, listed as vulnerable under both the Threatened Species Conservation Act and the Environment Protection and Biodiversity Conservation Act, occurs across the reserves. The listed threats to the koala most relevant to the Far South Coast population are fire, drought and extreme temperatures, habitat modification, predation by dogs and exacerbating impacts associated with climate change (DECC 2008b).

In 2016 the NSW Chief Scientist released an independent review on the status of koalas in New South Wales. It recommended that selectively across the state koala numbers should be stabilised and then increased by protecting, rehabilitating and connecting koala habitat and by managing and mitigating threats to koalas. The study estimated that a 26% decline has occurred in the NSW population over the past three koala generations (15–21 years) and predicts a similar decline for the next three generations (CSEO 2016).

Analysis of reported sightings by residents in the Bermagui-Cobargo area (DECCW 2008a) reveals a decline in koala numbers in recent decades in forests to the north of the Bermagui River. Surveys managed by the NSW Office of Environment and Heritage in the periods 2007–09 and 2012–14 (DECCW 2010; OEH 2016b) suggest that koala numbers were at least stable in that period and that the Murrah Flora Reserves form a key part of the habitat sustaining the remaining koala population.

The 2007–09 survey was undertaken and funded by NPWS and FCNSW. The 2012–14 survey was undertaken by the Corridors and Core Habitat for Koalas on the NSW Far South Coast project (hereinafter referred to as the Koala Project), a NSW interagency program funded by the Australian Government's Biodiversity Fund. Both surveys used community-based survey contractors and volunteers.

The survey results suggested that the population recorded in the Murrah Flora Reserves is the last one known to persist on the south coast, consisting of between 30 and 60 koalas. Although extinction of this population is a real possibility, consistent results from each survey period give some confidence that the population is stable and capable of recovery (DECCW 2010; OEH 2016b).

The survey results were consistent with the findings of Hindell and Lee (1987) and Jurskis and Potter (1997) suggesting that koalas prefer larger trees. The discontinuation of timber harvesting in the Murrah Flora Reserves is expected to improve this aspect of the koala's habitat.

Koalas are also known to select feed trees based on leaf chemistry. The koala surveys have been recording leaf chemistry of occupied and unoccupied trees. The results show, however, that there are no measurable differences in leaf chemistry between trees at occupied and unoccupied sites. It is concluded that the range and density of the koala population is not significantly limited by leaf chemistry and therefore it is possible that the existing low-density koala population is capable of expanding to unoccupied forest if threats are controlled (Stalenberg et al. 2014).

The aim is that with the cessation of forestry and some specific management actions, koala recovery in the Murrah Flora Reserves and adjacent forest can be realised over time. This will be tested in the long term by monitoring and evaluation within an adaptive management framework.

Long-nosed potoroo

The Murrah Flora Reserves support the long-nosed potoroo, which is listed as vulnerable under both the Threatened Species Conservation Act and the Environment Protection and Biodiversity Conservation Act. The reserves' potoroos are part of an important, but fractured, coastal population that is the focus of a Local Land Services (LLS) cross-tenure conservation program. The program has established and undertaken monitoring at more than 50 plots on private properties adjoining and near to the reserves, and is providing community education about the conservation of the species. In work that complements NPWS wild dog/fox control on park estate, LLS is undertaking control programs on private properties including some near to the Murrah Flora Reserves as part of the potoroo program.

Utilities and inholdings

Telstra subsurface phone lines run throughout the reserves and are marked in numerous locations. A National Broadband Network tower and town water supply tanks are located adjacent to the Bermagui Flora Reserve between Nutleys Creek Road and Alexander Drive.

The reserves have 149 neighbouring private lots, 23 of which are inholdings. The number of adjoining lots per reserve are as follows:

- Bermagui Flora Reserve: 21 private lots and one lot owned by Bega Valley Shire Council
- Murrah Flora Reserve: 30 private neighbouring lots of which 8 are inholdings
- Mumbulla Flora Reserve: 66 neighbouring lots of which 15 are inholdings
- Tanja Flora Reserve: 32 neighbouring private lots.

Approximately 59 of these lots obtain primary access through the network of reserve roads and trails.

Encroachments

A number of encroachments have been identified within the reserves that require further investigation to determine their legal status and define strategies to manage each issue. The encroachments detected include fences, gates, miscellaneous private materials and buildings. Copies of all relevant Forestry Commission and FCNSW documentation will be provided to NPWS to facilitate the management of these issues, for example any practical access and user agreements.

5. History and heritage

Aboriginal history and heritage

The lands that are the Murrah Flora Reserves lie within the traditional Country of the Djirringanj Yuin (Djuwin) People. These lands and the surrounding landscape contain many important and sacred sites to the Yuin people and other Aboriginal groups that were forced or chose to come to this area.

For much of the year, Aboriginal people lived along the shores of the coastal lakes and estuaries where food and game were plentiful as evidenced from the many shell middens that line the waterways and estuaries. They frequently travelled through the lower-altitude coastal forests of the reserves to reach special hunting and ceremonial areas, all the while managing the landscape with fire and ceremony. These linkages through the coastal forests, along with native species and habitats, form part of a single cultural landscape (OEH 2014). Egloff et al. (2005) document evidence of cultural grouping and ceremonial interaction for the purposes of trade, ceremony and kinship between Djirringanj and more broadly the Yuin Nation and adjoining nations. These nations included the Bidwell, Ngarigo, Ngunawal, Gundungurra and Tharawal peoples.

Since the early 1900s many Aboriginal people have worked in the timber industry in southeast New South Wales, which provided employment, stability and a connection with Country. Feary (2008) documented a broad Aboriginal involvement in the timber industry noting that:

... they (Aboriginal workers) told me that during the 1950s and 1960s on the south coast, forestry was a major employer of Aboriginal people, in the sawmills and as fallers in the forests; they were 'friends of the Kooris', at a time when racism and inequality denied many Aboriginal people employment in the mainstream economy.

This history of involvement, both Aboriginal and European, is not well-documented across the forested landscape but many Elders within the communities still hold this knowledge as oral history. For this reason, the working plan recommends the commissioning of a research report based on interviewing local Elders from both the Aboriginal and non-Aboriginal community, to be conducted as soon as practical.

Following a long campaign by the local Aboriginal community, the Biamanga Aboriginal Place was declared in 1980 over an area of Mumbulla State Forest. Most of the place became included in Biamanga National Park, reserved in 1998 through the Eden Regional Forest Agreement process; however, a small area is contained in Mumbulla Flora Reserve.

Biamanga National Park was formally handed back to its traditional owners in May 2006. The Aboriginal community, by way of a majority Aboriginal owner board of management, has full care, control and management of this park, under Part 4A of the *National Parks and Wildlife Act 1974*. Plans of management have been developed for both Biamanga and Gulaga national parks, and they continue to be jointly managed through a lease agreement with NPWS.

Plan of Management Yuin Bangguri (Mountain) Parks – incorporating Gulaga National Park and Biamanga National Park states it is a priority to manage the mountains as a single landscape and increase the connectivity and protection of land between them. Given this desire, and the strong cultural connections Aboriginal people have with this area, this working plan supports a close and effective partnership with the Biamanga and Gulaga national parks boards that encourages Aboriginal connection to Country.

It is a clear and consistent aspiration of the local Aboriginal owners that the reserves become part of Biamanga National Park and are managed under the Yuin *Bangguri* (Mountain) Parks Plan of Management (OEH 2014).

Forest management history and heritage

The state forests that comprise the Murrah Flora Reserves were first dedicated as follows:

- Mumbulla State Forest on 2 November 1917
- Bermagui and Murrah state forests on 4 November 1914
- Tanja State Forest on 28 September 1917.

Timber cutting in the region was well underway by the 1890s with the operation of a large mill at Tanja. A glimpse of the timber-cutting history was provided by Henry Lawson who wrote in his poem *Bermagui – In a Strange Sunset* (1910) that there were 'stacks of sleepers, sleepers and sawn timber along the darkening clay road'.

Originally operations included mostly selective harvesting (often referred to as 'logging') for the largest and straightest logs, but over time the market for wood products changed, and more intensive operations became the norm (Lunney & Moon 1988). Railway sleeper-cutting ceased in about 1968 and sawlog-only operations not long after.

With more intensive operations came the policy of Timber Stand Improvement (TSI) targeting the removal of older trees thought to be competing with desired regeneration of straight, millable sawlogs. This is known to have been undertaken in some areas of the Murrah Flora Reserves. TSI was a more intensive operation than selective harvesting. Lunney & Moon (1988) documented 1100 hectares of TSI within the Mumbulla State Forest undertaken between 1964 and 1973.

'Integrated' harvesting, where both sawlogs and pulpwood is taken, commenced in Mumbulla State Forest in the 1970s. These operations involved intensive harvesting in alternate coupes, which aimed to spread the impacts throughout the forest, and returning to harvest the adjoining coupes after a period of regeneration. Within most of the reserves only the first round of alternate coupe harvesting was ever undertaken, leaving a patchwork of regenerating and mature forest throughout. Integrated harvesting continued into the 1990s although there have been few such operations in the Murrah Flora Reserves since 1997.

Disturbance by harvesting interwoven with other factors has influenced the current condition of these forests. Thick stands of regenerating black she-oak and other dense regrowth are now a management concern because of their apparent incompatibility with known koala habitat characteristics.

Fire history

Yuin community groups living in and around the coastal forests between Bermagui and Tathra used traditional fire management for a variety of reasons and one fire could serve a number of complex purposes or fulfil a single purpose. The Yuin *Bangguri* (Mountain) Parks Plan of Management records that:

Fire was an integral part of 'cleaning up Country' [opening up the mid storey by reducing fuel loads] over the thousands of years of Aboriginal land management. Fires were lit for many reasons: to make travelling easier; to protect sacred areas; to protect food resources from later fires; to clear around camp sites; to signal to others; and to fulfil spiritual and cultural obligations. These burning practices had the effect of promoting suitable habitats for a range of different plants and animals, and have shaped ecosystems including the dry sclerophyll forests of south eastern Australia. There were also areas which were not burnt, including areas around sacred sites and rainforest. (OEH 2014)

Advice provided by the boards of management for the Aboriginal-owned Biamanga and Gulaga national parks, derived from oral histories, suggests a traditional burning regime was used, and in some areas continued well after colonisation. This would have had the effect of opening up or keeping open many local sclerophyll forests and woodlands.

Aboriginal owners of the Biamanga and Gulaga national parks will have opportunities to undertake traditional burning within the Murrah Flora Reserves.

It is accepted that past Aboriginal burning practices and their ecological outcomes may have varied considerably. Although the exact historical situation may never be known, it is quite possible that much of the forests within the Murrah Flora Reserves are now structurally different to those originally inhabited by Aboriginal people and change in fire regime is likely to be a major contributing factor.

Much has been written on the condition and structure of Australia's vegetation prior to European settlement and the changes in it since then. While it is generally accepted that the structure and composition of remnant forests on the NSW far south coast have changed since European settlement as a result of fire and other factors, this would have varied from place to place and there may be no fixed pattern to this change. Nonetheless it is interesting context to the working plan and for this reason some texts are summarised below.

The use of fire by Yuin people was first recorded by Europeans when *HMS Endeavour* sailed up the coast on 18 April 1770. As the ship passed Mount Dromedary (Gulaga) Joseph Banks, Australia's first recognised naturalist, recorded smoke from small fires presumably set by Aborigines 'a little way inland and in the evening several more' (Beaglehole 1963).

Post-colonisation, Howitt (1890) recorded a rapid thickening of woodlands and forests in the Gippsland of Victoria and associated this with the vast reduction in Aboriginal burning and the new fire regime imposed by the European settlers. Gott (2005) notes that early European descriptions emphasised the open nature of dry sclerophyll forests, and cites observations of dense revegetation where traditional Aboriginal land uses, such as periodic burning, had ceased. Romanin et al. (2016) broadly support the notion that Aboriginal land management maintained eucalypt savanna and that European disruption of Aboriginal management resulted in changed fire regimes and associated ecological changes. Rose (1996) writes that 'Aboriginal burning practices are based on patch-burning with low intensity fires over a number of years to create a mosaic of habitats'.

The more recent fire history has been established from spatial datasets gathered by NPWS, FCNSW and RFS. Wildfire events in NSW far south coast reserves were mostly unrecorded before 1950. The large and devastating fires in the Bega Valley in 1952 probably affected the reserves but the extent is unknown. A large wildfire burnt across Murrah, Mumbulla and Tanja precincts in November 1980. Fire records improved after 1980 and have been maintained since that time for both wildfire events and controlled burns (for post-harvesting regeneration or hazard reduction). Wildfire is recorded as occurring in the Mumbulla precinct in 1968, and in Biamanga National Park in 2002 and 2004. No significant wildfires have been recorded in the reserves area since 1980 (OEH 2011).

Fire has been and continues to be a complex management issue in the reserves. Inappropriate fire regimes can have deleterious effects on forest health, including increased risk to threatened native plants and animals, their food sources and shelter, but also soil condition, hydrology and other environmental conditions. High frequency fire is listed as a key threatening process under the Threatened Species Conservation Act (NSW SC 2000).

The reserves' fire history shows us that the threat of wildfire is present and unpredictable and the current draft fire management strategy (OEH 2017a) aims to reduce these risks to life, property and biodiversity in the Murrah Flora Reserves and surrounding parks.

Other history and heritage

Alluvial goldmining occurred in the area of the reserves particularly around Tanja Flora Reserve until the early 1900s. Reef mining also occurred throughout the region but was short lived.

The fur trade was at its peak in the late 19th century and koala-skinning operations were undertaken in the Bega Valley (Eco Logical Australia 2006). Koalas were protected from hunting in 1927. Recreational hunting of native animals in the reserves has been illegal since 1974 and has not been recorded as a management issue in recent times.

A detailed history of Mumbulla State Forest (Lunney & Moon 1988), together with other publications detailing the results of ecological research in that forest was undertaken in the 1970s and early 1980s. It provides a rich archive of scientific material which, when compared to today's known distribution of species, would seem to indicate some ongoing biodiversity decline across the Bega district and surrounds. In particular, several frog species have declined since the 1980s presumably following the spread of *Chytrid* fungus, while many small terrestrial mammal species have declines beginning around 1900.

People from nearby towns, communities and farms have harvested timber from the reserves for generations, mainly for firewood, fence posts and building. Although now illegal, this harvesting continues at a small scale, with tree felling and collection of fallen timber documented during the winter of 2016.

6. Current usage

At the time of reservation the following activities and uses occurred in the Murrah Flora Reserves:

- Wapengo trigonometric station located in Mumbulla Flora Reserve
- eight beehive set-down locations with apiary (beekeeping) permits located across all reserves
- utility occupation permits for three powerlines (Essential Energy) traversing the northern part of Bermagui Flora Reserve and the southern and easternmost sections of Mumbulla Flora Reserve and for a water main in Bermagui Flora Reserve
- an asset protection zone (buffer) within Tanja Flora Reserve covered by an occupation permit
- an NBN tower located in the eastern section of Bermagui Flora Reserve
- a permit providing for access through Mumbulla Flora Reserve to a telecommunications tower located on Mumbulla Mountain in the neighbouring Biamanga National Park
- seven research plots located within Mumbulla Flora Reserve and a number of areas marked for arboreal mammal survey. These are historic research plots that can be remeasured in future if required in line with activities permitted with conditions
- Aboriginal cultural practices.

No formal visitor facilities exist in the Murrah Flora Reserves but there are informal opportunities on the Bermagui River for camping and picnicking. There has been recent interest in cycling within Tanja and Mumbulla flora reserves and a number of mountain bike race events have been held under a special-purpose permit, each involving over 100 participants.

There is a limited amount of four-wheel driving and car touring use in the reserves. Some roads are used as thoroughfares and connections, as well as being primary access to private properties. Access agreements with FCNSW to inholdings and neighbours exist. An action of this working plan is to validate these agreements and provide certainty to those landholders. Biamanga Cultural Area (Aboriginal Place) is accessed through the reserves.

A limited amount of horse riding occurs in the reserves, mainly undertaken by adjoining landholders. Bushwalking and dog-walking occurs but is also limited to areas adjoining

private properties. There is evidence of illegal firewood cutting and unregistered trail-bike riding in the reserves.

An important ongoing activity is the koala monitoring program, which has recorded koala occupancy and activity levels and other ecological data throughout the reserves and adjoining areas.

A wild dog (*Canis lupus familiaris / dingo*) and fox (*Vulpes vulpes*) ground-baiting program to reduce predation of native animals (including koalas and potoroos) is continuing and has been expanded outside of reserved lands. '1080' baits are prepared by LLS and managed across 39 stations by NPWS and over 50 properties by private landholders.

NPWS is aware of a number of private encroachments into the reserves. NPWS will work with the Department of Primary Industries (DPI) and FCNSW to resolve all such encroachments.

7. Management

Objectives of management

The Murrah Flora Reserves will be managed by NPWS as land manager in accordance with the principles, objectives and legislative framework of the Forestry Act. Within this context, the objectives of management will be to:

- implement the koala monitoring program and contribute to the enhancement of koala habitat
- provide for Aboriginal community participation in the conservation of natural and cultural values and practices
- manage wildfire, fuel loads and response capabilities in partnership with fire authorities, surrounding landowners and NPWS wildlife ecologists
- integrate reserve management with adjoining land management programs
- maintain a road and trail network and other infrastructure that can support the required management activities and visitor enjoyment of the reserves
- provide for community engagement in management planning and operations
- deliver on the current regional pest management strategy
- increase knowledge of the reserves and their natural and cultural values.
- improve biodiversity.

Murrah Flora Reserves is a large forested area now excluded from timber harvesting. With time and adaptive management koala habitat quality and biodiversity should improve. If this is not apparent after an appropriate evaluation period, then a change in management strategy would occur, or the objectives of management as expressed in this working plan would be changed.

An <u>interim working plan</u> was developed by NPWS and approved by FCNSW and has been in place since reservation. This draft final working plan builds on that original work.

Adaptive management

Management of the reserves will be undertaken in accordance with the <u>Adaptive Management Position Statement</u>. In simple terms this means implementing safe and suitable management actions while learning about which actions and techniques are most effective at achieving the required objectives.

An adaptive management model designed to meet the needs of reserve management planning is shown in Figure 2. Below that the management actions and policies for the Murrah Flora Reserves are listed and described. A simple monitoring evaluation and response (MER) sub plan will be developed to evaluate how well these actions are meeting the objectives of the plan and enable changes to actions as required. An important feature will be the use of simple key performance indicators (KPIs) in a manner commensurate with the risks involved and the resources available.

As outlined below an adaptive approach is being advanced for the fire hazard reduction operations and koala habitat rehabilitation trials already underway. The MER sub plan will incorporate these flagship actions along with the other working plan actions.

Monitoring & evaluation in the longer term may indicate that changing the objectives of this working plan is required. A critical reduction in management resources could also trigger such a need. Changes to the objectives would require an update of the working plan in consultation with stakeholders.

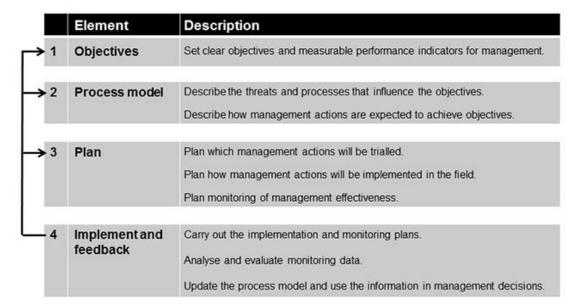


Figure 2 Elements of an adaptive management process for management plans (OEH 2017b)

Management actions

A working list of management actions is included in Appendix 4. This list has been developed from each of the subject headings below and prioritised in relation to the above objectives. In keeping with an adaptive management approach these actions will be reviewed after five years or when new critical information arises.

Koala population

The NSW Chief Scientist reports that the main threats to koala populations such as habitat loss and fragmentation, vehicle strike, dog attack, fire, disease, drought and heatwave, are well known. The report also says that while the scale and impact of particular threats vary across the state many of these threats are unlikely to abate and some will be intensified or exacerbated by climate change (CSEO 2016). The outcomes of this report are being used in the development of a whole-of-government NSW Koala Strategy and have been used in the development of this working plan.

Impacts on koalas and their habitat from clearing, other land-use and environmental changes (temperature increase and drought) have been significant contributors to the

decline of koalas in the Eden region (Lunney et al. 2014). Within this context wildfire (and associated reactive management) and predation are probably the most immediate and major threats to the Murrah koala population. However, should the higher temperatures and more severe periods of drought predicted for the region (OEH 2016c) occur, additional declines are likely to occur, particularly due to wildfire, degradation of browse quality (Lawler et al. 1997) and defoliation (Jaggers 2004). Changes in other more complex threats such as dieback are less clear.

Disease (particularly *Chlamydia* spp.) is documented as a threat to koalas (DECC 2008b), and may be a significant factor contributing to low koala numbers in the Murrah landscape. There are numerous strains occurring across the koala's range, some of which may be more virulent than others. There is likely to be varying levels of resilience to the disease in different populations. There is currently no information about the disease status of the Murrah Flora Reserves population. A research project with the University of Sydney is currently underway, analysing fresh koala pellets from the local area. It may provide knowledge of the prevalence and strains of *Chlamydia* affecting the Murrah population.

The monitoring of koala distribution and occupancy rates will continue with a regular number of grid sites reassessed annually. Data analysis comparing this with previous results will be undertaken by the University of Canberra.

All fresh pellet and tissue samples opportunistically collected will be and are being provided to the Koala Health Hub to assist research into the genetics and disease status of the population.

This monitoring and emerging techniques or technologies may generate the need for new or changed management actions as per the adaptive management framework.

Koala habitat improvement

Agency staff and contractors working on koala surveys (1996–98, 2007–09 and 2012–14) have repeatedly observed that many areas throughout the Murrah Flora Reserves have a modified floristic composition and structure apparently due to disturbances including harvesting and fire. These areas are dominated by dense black she-oak, silvertop ash and/or stringybark regrowth, which contributes to higher vertical fuel-loads and supresses the regeneration of koala browse species, particularly woollybutt.

The NSW Saving our Species Iconic Koala Project is supporting a research program trialling combinations of silvicultural and regeneration techniques at designated treatment plots to test their effectiveness in enabling the regeneration of eucalypt species preferred by koalas. Most of the research plots are in the reserves. A Review of Environmental Factors and Determination has been approved for the project (EnviroKey 2017), the Statewide Koala Advisory Committee has been advised and treatment applications in the plots are currently underway.

Treatments are being undertaken in 30 20m x 20m plots. The treatment matrix includes the application of fire, thinning, raking away ground litter and direct seeding, with some plots containing mature seed trees of the preferred species and some where these are absent. In the case of the thinning plots an additional 10m strip to the north is also thinned, to assist with light penetration.

This monitoring may generate the need for new or changed management action as per the adaptive management framework.

Cultural values and Aboriginal involvement in land management

Gulaga and Biamanga boards of management were invited into a partnership to develop opportunities for complementary cultural and ecological management of the reserves. The boards of management and Aboriginal owners have provided a significant contribution to the development of this plan.

Ongoing community discussions are planned to enable cultural aspirations to be integrated with other reserve operations, promote Aboriginal cultural values (i.e. knowledge, appreciation, sites and landscapes) and support increased Aboriginal employment in the management of the reserves. These initiatives are likely to involve the Biamanga and Gulaga national parks boards of management, Merrimans and Bega local Aboriginal land councils and other community groups and individuals.

The boards aspire to reintroduce traditional fire management practices, while also contributing to meeting hazard reduction targets. The boards have stated (OEH 2014) that they are keenly interested in such an approach and can adapt and apply their practices as appropriate to meet strategic and safety requirements.

An action in this working plan is for NPWS and RFS staff to provide fire management training to the Aboriginal community to the NSW standards. This training will help them to safely implement traditional fire management practices and achieve greater connection with Country.

Roads and infrastructure

There are over 200 kilometres of roads and trails in the reserves. An assessment was completed to determine those roads needed for management and public access and the standard to which they should be maintained. Those roads no longer required at the current standard are to be downgraded or closed.

The roads assessment has shown the existing road network provides more than adequate access to the Murrah Flora Reserves. Therefore, construction of new roads will be permitted only in exceptional circumstances and consistent with the following principles:

- no practical alternative is available
- the values of the Murrah Flora Reserves will not be significantly affected
- opportunity is provided for public comment on any proposal.

An additional part of this assessment will be undertaken to determine if any of the roads requiring closure could be re-used for other recreational purposes such as walking tracks and horse riding or mountain bike trails. This will require consultation with local recreation groups and NPWS staff.

A number of quarries are located in the reserves that provide materials for road maintenance operations. An action of this plan is for NPWS to ensure the legality and continuity of such gravel sources.

NPWS will continue to maintain and upgrade signage for the reserves.

NPWS will investigate and seek external funding to help conserve existing informal recreational areas, such as at popular river sites.

NPWS will follow standard road maintenance and rehabilitation procedures, including soil hygiene protocols when using machinery, to reduce the risk of weed infestation and the introduction of *Phytophthora cinnamomi*, an exotic soil-borne water fungus that causes dieback in susceptible native plants.

An inventory of the reserves' road infrastructure is located at Appendix 3.

Weeds

No significant weed threats in the reserves have been identified, although there are some minor weed infestations of blackberry (*Rubus fruticosus* agg.), spear thistle (*Cirsium vulgare*), groundsel bush (*Baccharis halimifolia*), fireweed (*Senecio madagascariensis*), cape ivy (*Delairea odorata*), creeping oxalis (*Oxalis corniculata*) and a range of succulents. Periwinkle (*Littorina litorea*) and willows (*Silax* spp.) have also been reported in some areas of the reserve.

Dumping of garden waste (and the weeds it brings) has been identified as a threat to the reserves, especially on roadsides near to neighbouring communities.

Native plants not endemic to the reserves have been observed in disturbed areas although they are not yet determined to be invasive.

Weeds will be managed in accordance with the NPWS regional pest management strategy (OEH 2012), which includes specific actions for the Murrah Flora Reserves.

Pest animals

There have been extensive fox and wild dog baiting programs undertaken by FCNSW, OEH and LLS as part of a permanent landscape-scale predator control program across the reserves and adjoining areas. Ongoing monitoring as part of this program has revealed only scattered occurrences of dogs and foxes. Cats and deer have also been recorded in the reserves.

Pest animals will be managed in accordance with the NPWS regional pest management strategy (OEH 2012), including actions for the Murrah Flora Reserves which support the regional landscape-scale predator control program.

Fire

The draft Murrah Landscape Fire Management Strategy (FMS) (OEH 2017a) applies to 32,094 hectares across Biamanga National Park, Bermaguee Nature Reserve, Mimosa Rocks National Park and Murrah Flora Reserves. It extends across the landscape and provides protection for koala populations and habitat and human life and property. Specifically, it delineates strategic fire advantage zones (SFAZ) where low to moderate fuel levels are maintained primarily by the repeated application of fire at appropriate intensities. Outside of these zones fire management is focused on protecting koalas and generally meeting the quidelines for ecologically sustainable fire management for this forest type (NPWS 2004).

The Biamanga board originally led the development of a fire koala protocol that aimed to exclude the application of fire from koala activity cells. This was adopted in the now subsumed Biamanga National Park and Bermaguee Nature Reserve Fire Management Strategy (OEH 2011). In its management plan the Gulaga and Biamanga boards stated:

Fire is a major threat to koalas. We will help protect them from fire by applying low intensity burns in small patches in appropriate locations surrounding identified areas of koala activity to provide low-fuel buffers against wildfire. Our traditional burning practices will help us achieve this. We will also carefully consider the location of koala activity areas when planning responses to wildfire and try to minimise the impacts of wildfire and back-burning in these areas. (OEH 2014)

In the development of the new Murrah Landscape FMS, the University of Melbourne was engaged by the Koala Project to assess various options for hazard reduction, developed jointly by a team of RFS, OEH and FCNSW staff. The project used a computer-based fire simulator (Phoenix Rapidfire Fire Simulator) to predict where hot and intense wildfires were likely to cause most damage to property and koalas, and then assess the relative benefits of each option compared with what was predicted to occur with no hazard reduction burning.

In this way the most cost effective option to reduce the risk of fire to all these assets was identified. This option involves expanding the existing national park SFAZs into adjoining areas along the western side of the new flora reserves. This SFAZ option has been adopted as an important part of the FMS.

The project results were evaluated by a joint agency steering committee and input sought from local RFS brigades, the Biamanga National Park Board of Management and landholder participants in the 'Hotspots' program. The resulting FMS for the coastal forests between Bermagui and Tathra, which includes the Murrah Flora Reserves, Biamanga National Park and Mimosa Rocks National Park, is being finalised by the Bega Valley Bush Fire Management Committee and incorporated into the Bega Valley Bush Fire Risk Management Plan. The FMS informs all fire management planning and operations in the strategy area, including hazard reduction, habitat restoration and cultural burning.

A key additional initiative in this bush fire risk management plan will be increased agency support to landholders and residents to improve asset protection, neighbourhood support networks, and capacity for carefully considered responses in the event of wildfire. RFS will be available to assist landholders through a range of programs.

An action of this plan is to deliver the FMS in the Murrah Flora Reserves.

The draft of the bushfire management section of the whole-of-government NSW Koala Strategy recommends further research to improve our understanding of the impacts of fire (and the impacts of the absence of fire) on koalas and koala habitat and to ascertain the risk factors to inform the situations that would place a koala population at risk.

The monitoring programs assessing koala population trends and habitat rehabilitation treatments both in the reserves and in the Murrah landscape more broadly will contribute to the broader research program being developed by the strategy.

Community engagement

[Consultation with the local community, interest groups and key stakeholders on this draft final plan will be undertaken to seek input on the proposed management of the Murrah Flora Reserves before finalisation of the working plan.]

The local community has a high level of interest in the Murrah Flora Reserves, particularly its koala population, with some groups having campaigned for tenure change and koala conservation outcomes in this area for many years. Other users and residents have been more sceptical about the land-use and management change.

The Koala Project survey and monitoring program has significant Aboriginal and non-Aboriginal community involvement, which is contributing to knowledge of the distribution, habitat preferences and conservation status of the resident koala population.

An important action included in this plan is to continue and expand community involvement in the planning and management of the reserves, particularly regarding koala monitoring and habitat rehabilitation. The outcomes of this plan will be shared with the community at key milestones, and feedback will be considered before any significant changes are made.

Other community engagement activities for the reserves include:

- NPWS and RFS engaging with the Aboriginal community on fire management planning and implementation
- NPWS engaging with surrounding landholders through Hotspots workshops to inform the community about NPWS fire management activities
- RFS (and NPWS) providing support through the RFS state mitigation program to help neighbours and landholders prepare asset protection zones and implement burning on private land

- NPWS processing permits for the community and interest groups for activities outlined in Section 8 'Activities permitted with conditions'
- NPWS continuing to work with LLS on a range of conservation projects including the potoroo project
- NPWS continuing to work with Bega Valley Shire Council to manage surrounding development, public road links, invasive species and illegal dumping
- NPWS helping to build the capacity of volunteer conservation organisations to foster community understanding of the reserve's values and the threats to these.

Encroachments

NPWS is aware of a number of private encroachments into the flora reserves. Following a review of their legal status NPWS will work with DPI and FCNSW to resolve all such encroachments. This could include removal of illegal structures.

8. Permissible activities

In accordance with the general rules for flora reserves under the Forestry Act, and the need to protect koala habitat and the cultural landscape, permission and approval for activities within the Murrah Flora Reserves will apply as follows:

Activities not permitted

The following activities will not be permitted in the Murrah Flora Reserves:

- commercial timber harvesting
- removal of forest products and materials (except for approved actions under the koala habitat rehabilitation plan)
- grazing by domestic stock
- mineral fossicking
- hunting of any native, game or pest species
- use of unregistered vehicles
- off-trail use of any vehicle
- domestic dogs, except under the conditions outlined below
- solid-fuel fires (e.g. camp fires).

Activities permitted with conditions

Many activities will generally be permitted subject to assessment and, if granted, conditions applied by the land manager (NPWS) consistent with the Forestry Act and policies and guidelines. Permits can only be issued for activities within flora reserves following approval by the OEH Chief Executive under s.61(1) of the Forestry Act.

Activities only allowed by permit include:

- Scientific studies (e.g. native animal or plant surveys).
- Maintenance of existing roads and fire trails, including the operation of existing quarries for road maintenance purposes.

- Reserve management activities, including unsafe tree removal, fencing, signage, infrastructure maintenance, habitat rehabilitation and pest animal and noxious weed control.
- Group recreational activities involving more than 20 people.
- Prescribed burning and other fire management operations in accordance with the reserve fire management strategy.
- Koala habitat rehabilitation and fire risk mitigation work to prevent harm and encourage preferred koala tree species.
- Beekeeping (renewal, transferral or reallocation of existing permits [sites] only, no new sites will be approved). This is currently managed by FCNSW under a local agreement with NPWS.

Activities permitted without approval or conditions

The following activities are permitted in the Murrah Flora Reserves:

- nature-based activities such as picnicking, bushwalking, and photography
- horse riding and cycling on the publicly accessible, formed roads and trails, as permitted in Appendix 3
- dog walking on-lead on publicly accessible formed roads and trails (to protect native plants and animals)
- use of registered motor vehicles operated by licensed drivers on publicly accessible roads and trails
- group recreational activities (less than 20 people)
- Aboriginal cultural activities not requiring a permit
- activities allowed by a continuing valid permit.

9. Monitoring, reporting and review

Koala monitoring

Koala survey and monitoring has been undertaken since 2007 prior to the reservation of the Murrah Flora Reserves. This original work was used as a base for the design of the current koala monitoring program. The current program meets the koala conservation objectives of this working plan and can be adapted as information arises. In the long term the monitoring should also inform the outcomes of the habitat rehabilitation trials discussed in Section 7.

The current monitoring program has been carefully designed with assistance from University of Canberra biometricians to optimise survey effort and statistical return. The Murrah landscape has been divided into five sub-areas containing 416 grid sites to be assessed over a six-year period. The first phase of this program was completed in June 2017 and may result in further refinements of the design for the final five years of monitoring. The work from 2017 to 2023 is to be undertaken by contractors (including those provided by local Aboriginal land councils), volunteers and OEH staff, under the NSW *Saving our Species* program.

NPWS will continue to work consistent with emerging science and policy under the whole-ofgovernment NSW Koala Strategy and with other agencies such as DPI that also undertake research and management of koalas at the landscape scale.

Koala habitat monitoring

As discussed in Section 7, the koala habitat rehabilitation trials will include a core vegetation monitoring component. If this monitoring records that regeneration of koala feed species has been triggered by the trials, then broader rehabilitation actions will be planned based on this success. Community participation and 'on-Country' cultural activities will be integrated into these programs where possible.

General monitoring and reporting

A five-year review cycle is proposed for this working plan; however, this does not restrict an earlier review if significant new information becomes available. In addition to the koala program monitoring the following general monitoring will occur:

- An annual check of road and other infrastructure conditions, particularly regarding road downgrades, closures and re-use.
- NSW State of the Parks reporting. This occurs every three years and reports in general terms on the condition of natural and cultural values within the NPWS park system.
- Any ecologically sustainable forest management (ESFM) reporting that is required under the Forestry Act.
- Reporting on overall fuel loads and hazard reduction event outcomes (post-burn assessment reporting).

A list of actions for this working plan, including monitoring, is included in Appendix 4.

10. References

AGG 2016, Legacy Reports, Australian Stratigraphic Units Database, Australian Government Geoscience, Canberra.

Baur GN 1965, Research Note 17: Forest Types in New South Wales, Forestry Commission of NSW, Sydney.

Beaglehole JC 1963, *The Endeavour Journal of Joseph Banks 1768–1771*, Volume II, Angus and Robertson, Sydney.

Beukers M & Miles J 2005, 'Vegetation Classification and Maps for Far South Coast of NSW', internal document, Office of Environment and Heritage, Sydney.

Blay J 2015, On Track: Searching out the Bundian Way, University of NSW Press, Sydney.

BOM 2016, Climate Data Online for Merimbula, Australian Government Bureau of Meteorology, Canberra, viewed November 2016, www.bom.gov.au/climate/averages/tables/cw 069093.shtml.

CSEO 2016, Report of the Independent Review into the Decline of Koala Populations in Key Areas of NSW, Chief Scientist and Engineers Office, NSW Government, Sydney.

DECC 2008a, 'Koalas in forests to the west and south-west of Bermagui: a summary of information provided by local residents regarding the low-density koala population occupying forests to the west and south west of Bermagui', unpublished report to the Department of Environment and Climate Change by Chris Allen.

DECC 2008b, *Recovery plan for the koala (Phascolarctos cinereus)*, Department of Environment and Climate Change, Sydney.

DECCW 2010, Koala surveys in the coastal forests of the Bermagui–Mumbulla area: 2007–09 – An interim report, Department of Environment, Climate Change and Water NSW, Sydney.

DEE 2016, *National Landscapes*, Department of the Environment and Energy, Canberra, viewed 2016, www.environment.gov.au/topics/national-parks/national-landscapes-0.

Eco Logical Australia 2006, *Far South Coast Koala Management Framework*, report prepared for the NSW Department of Environment and Conservation, Sydney.

Egloff B, Peterson N & Wesson S 2005, *Biamanga and Gulaga Aboriginal cultural association with Biamanga and Gulaga National Parks*, University of Canberra, Canberra.

EnviroKey 2017, Review of Environmental Factors: Proposed Koala Habitat Rehabilitation, South East Coastal Forests, a report prepared by EnviroKey for NSW Office of Environment & Heritage, Report no. 17, REF-014, Version 1.0, 30 March 2017.

FCNSW 2016, 'Logging records for Mumbulla, Tanja, Murrah and Bermagui State Forests, Reserve numbers 187, 188, 189 and 190', unpublished records compiled by the Forestry Commission of NSW, Eden.

Feary S 2008, Social Justice in the forest: Aboriginal engagement with Australia's forest industries, *Transforming Cultures e Journal* 3(1): 265–290.

Gammage B 2011, The biggest estate on earth, Allen and Unwin, Sydney.

Gott B 2005, Aboriginal fire management in south-eastern Australia: Aims and frequency, *Journal of Biogeography* 32(7):1203–1208.

Howitt AW 1890, *The Eucalypts of Gippsland: influence of settlement on the Eucalyptus forests*, The Transactions of the Royal Society of Victoria.

Hindell MA & Lee AK 1987, Habitat use and tree preferences of koalas in a mixed eucalypt forest, *Australian Wildlife Research* 14: 349–360.

IBRA 2012, *Interim Biogeographic Regionalisation for Australia Version* 7, Department of the Environment and Energy, Canberra.

Jaggers J 2004, Estimating the extent of declining forest in south-east New South Wales, Research Division, South East Region, State Forests of NSW, Sydney.

Jurskis V & Potter B 1997, Koala Surveys, Ecology and Conservation at Eden, State Forests of NSW, Beecroft.

Keith DA & Bedward M 1999, Native vegetation of the South East Forests region, Eden, New South Wales, *Cunninghamia* 6(1): 1–218.

Lawler IR, Foley WJ, Woodrow IE &Cork SJ 1997, The effects of elevated CO₂ atmospheres on the nutritional quality of Eucalyptus foliage and its interaction with soil nutrient and light availability, *Oecologia* 109: 59–68.

Lunney D & Moon C 1988, 'An Ecological View of the History of Logging and Fire in Mumbulla State Forest on the South Coast of New South Wales', *Australia's ever-changing forests: Proceedings of the First National Conference on Australian forest history*, University of New South Wales, University College, Australian Defence Force Academy.

Lunney D, Stalenberg E, Santika T & Rhodes JR 2014, Extinction in Eden: identifying the role of climate change in the decline of the koala in south-eastern NSW, *Wildlife Research* 41: 22–34.

NPWS 2004, *Guidelines for Ecologically Sustainable Fire Management*, NSW National Parks and Wildlife Service, Sydney.

NSW SC 2000, Final Determination to List High Frequency Fire Resulting in the Disruption of Life Cycle Processes in Plants and Animals and Loss of Vegetation Structure and

Composition as a Key Threatening Process on Schedule 3 of the TSC Act, New South Wales Scientific Committee,

www.environment.nsw.gov.au/threatenedSpeciesApp/profile.aspx?id=20014.

OEH 2011, Biamanga National Park and Bermaguee Nature Reserve Fire Management Strategy, Office of Environment and Heritage, Sydney.

OEH 2012, Regional Pest Management Strategy 2012–17: Far South Coast Region: A new approach for reducing impacts on native species and park neighbours, Office of Environment and Heritage, Sydney.

OEH 2014, Plan of Management Yuin Bangguri (Mountain) Parks incorporating Gulaga National Park and Biamanga National Park, Office of Environment and Heritage, Sydney.

OEH 2016a, NSW BioNet: Atlas of NSW Wildlife, Office of Environment and Heritage, Sydney, viewed 2016, www.bionet.nsw.gov.au.

OEH 2016b, Report on surveys conducted in 2012–14 for Koalas in coastal forests in the Bermagui/Mumbulla area of south-eastern NSW – Corridors and core habitat for koalas, Office of Environment and Heritage, Sydney.

OEH 2016c, South East and Tablelands Climate Change Downloads, Office of Environment and Heritage, Sydney, viewed 22 June 2017,

http://climatechange.environment.nsw.gov.au/Climate-projections-for-NSW/Climate-projections-for-your-region/South-East-and-Tablelands-Climate-Change-Downloads.

OEH 2017a, 'Draft Murrah Landscape Fire Management Strategy', unpublished draft in preparation, Office of Environment and Heritage, Merimbula.

OEH 2017b, Office of Environment and Heritage Adaptive Management Position Statement, Office of Environment and Heritage, Sydney, viewed 22 June 2017, www.environment.nsw.gov.au/research/adaptive-management.htm.

Romanin L, Hopf F, Haberle S & Bowman D 2016, Fire regime and vegetation change in the transition from Aboriginal to European land management in a Tasmanian eucalypt savanna, *Australian Journal of Botany* 64(5): 427–440.

Rose D 1996, Nourishing Terrains: Australian Aboriginal Views of Landscape and Wilderness, Australian Heritage Commission, Canberra.

Stalenberg E, Wallis IR, Cunningham RB, Allen C & Foley WJ 2014, Nutritional Correlates of Koala Persistence in a Low-Density Population, *PLOS ONE* 9(12): e113930.

Tulau MJ 1997, Soil Landscapes of the Bega-Goalen Point: 1:100,000 Sheet, map and report by the NSW Department of Land and Water Conservation, Sydney.

Appendix 1: Native plant list

Source: *NSW BioNet: Atlas of NSW Wildlife* (OEH 2016a). Atlas data come from a number of sources and are only indicative; the data cannot be considered a comprehensive inventory and may contain errors and omissions.

#Vulnerable: Commonwealth Environment Protection and Biodiversity Conservation Act 1999

Brunoniella pumilio Dwarf blue trumpet Y Y Y Pseuderanthemum variabile Pastel flower Y Y Y Y Y Adiantaceae Adiantum aethiopicum Common maidenhair Y Y Y Y Adiantum formosum Giant maidenhair Y Y Y Y Adiantum hispidulum Rough maidenhair Y Y Y Y Pellaea falcata Sickle fern Y Y Y Y Pellaea nana Dwarf sickle fern Y Y Y Y Pellaea nana Dwarf sickle fern Y Adoxaceae Sambucus australasica Native elderberry Y Anthericaceae Arthropodium spp. Y Caesia parviflora var. parviflora Thysanotus tuberosus Subsp. tuberosus Aphanopetalum resinosum Gum vine Y Y Y Y Apiaceae Apjum prostratum var. prostratum Centella asiatica Indian pennywort Y Hydrocotyle geraniifolia Forest pennywort Y Hydrocotyle laxiflora Stinking pennywort Y Hydrocotyle laxiflora Stinking pennywort Y Hydrocotyle sibthorpioides	Family/species	Common name	Bermagui	Mumbulla	Murrah	Tanja
Pastel flower Y Y Y Y Y Adiantaceae Adiantaceae Adiantum aethiopicum Common maidenhair Y Y Y Y Y Adiantum formosum Giant maidenhair Y Y Y Y Adiantum hispidulum Rough maidenhair Y Y Y Y Pellaea falcata Sickle fern Y Y Y Y Pellaea nana Dwarf sickle fern Y Y Y Y Anthericaceae Arthropodium spp. Y Caesia parviflora var. Parviflora Thysanotus tuberosus Aphanopetalaceae Aphanopetalaceae Aphanopetalum resinosum Gum vine Y Y Y Y Apiaceae Apium prostratum var. Prostratum Centella asiatica Indian pennywort Y Hydrocotyle geraniifolia Forest pennywort Y Hydrocotyle laxiflora Stinking pennywort Y Hydrocotyle laxiflora Stinking pennywort Y Hydrocotyle sibthorpioides Common fringennywort Y Hydrocotyle sibthorpioides V Y Y Hydrocotyle sibthorpioides	Acanthaceae					
Adiantaceae Adiantum aethiopicum Common maidenhair Y Y Y Y Y Adiantum formosum Giant maidenhair Y Y Y Y Adiantum hispidulum Rough maidenhair Y Y Y Adiantum hispidulum Rough maidenhair Y Y Y Pellaea falcata Sickle fern Y Y Y Y Pellaea nana Dwarf sickle fern Y Adoxaceae Sambucus australasica Native elderberry Y Anthericaceae Arthropodium spp. Y Caesia parviflora var. Parviflora var. Subspp. tuberosus Aphanopetalaceae Aphanopetalaceae Aphanopetalum resinosum Gum vine Y Y Apiaceae Apium prostratum var. Prostratum var. Prostratum Centella asiatica Indian pennywort Y Hydrocotyle acutiloba Y Y Y Hydrocotyle geraniifolia Forest pennywort Y Hydrocotyle laxiflora Stinking pennywort Y Hydrocotyle laxiflora Stinking pennywort Y Hydrocotyle sibthorpioides	Brunoniella pumilio	Dwarf blue trumpet		Y	Υ	
Adiantum aethiopicum Common maidenhair Y Y Y Y Y Adiantum formosum Giant maidenhair Y Y Y Y Y Adiantum formosum Giant maidenhair Y Y Y Y Y Adiantum hispidulum Rough maidenhair Y Y Y Y Y Y Pellaea falcata Sickle fern Y Y Y Y Y Y Y Pellaea nana Dwarf sickle fern Y Y Y Y Y Y Adoxaceae Sambucus australasica Native elderberry Y Y Anthericaceae Arthropodium spp. Y Y Y Y Y Anthericaceae Arthropodium spp. Y Y Y Y Y Y Y Y Y Y Y Y Y Y Y Y Y Y	Pseuderanthemum variabile	Pastel flower	Υ	Y	Υ	Υ
Adiantum formosum Giant maidenhair Y Y Adiantum hispidulum Rough maidenhair Y Cheilanthes austrotenuifolia Rock fern Y Y Y Y Pellaea falcata Sickle fern Y Y Y Y Y Pellaea nana Dwarf sickle fern Y Adoxaceae Sambucus australasica Native elderberry Y Anthericaceae Arthropodium spp. Y Caesia parviflora var. parviflora Thysanotus tuberosus Common fringe-lily Y Thysanotus tuberosus Aphanopetalaceae Aphanopetalaceae Aphanopetalum resinosum Gum vine Y Apiaceae Apiac	Adiantaceae					
Adiantum hispidulum Rough maidenhair Y Cheilanthes austrotenuifolia Rock fern Y Y Y Y Pellaea falcata Sickle fern Y Y Y Y Pellaea nana Dwarf sickle fern Y Adoxaceae Sambucus australasica Native elderberry Y Anthericaceae Arthropodium spp. Y Caesia parviflora var. parviflora Thysanotus tuberosus subsp. tuberosus V Aphanopetalaceae Aphanopetalum resinosum Gum vine Y Y Y Y Apiaceae Apium prostratum var. prostratum Centella asiatica Indian pennywort Y Hydrocotyle geraniifolia Forest pennywort Y Hydrocotyle laxiflora Stinking pennywort Y Hydrocotyle laxiflora Stinking pennywort Y Hydrocotyle sibthorpioides Y Y Y Hydrocotyle sibthorpioides	Adiantum aethiopicum	Common maidenhair	Y	Y	Υ	Υ
Cheilanthes austrotenuifolia Rock fern Y Y Y Y Pellaea falcata Sickle fern Y Y Y Y Y Pellaea falcata Sickle fern Y Y Y Y Y Pellaea nana Dwarf sickle fern Y Y Y Y Y Adoxaceae Sambucus australasica Native elderberry Y Anthericaceae Arthropodium spp. Y Y Y Y Y Y Y Y Y Y Y Y Y Y Y Y Y Y	Adiantum formosum	Giant maidenhair		Y	Υ	
Pellaea falcata Sickle fern Y Y Y Y Y Adoxaceae Sambucus australasica Native elderberry Y Anthericaceae Arthropodium spp. Y Caesia parviflora var. parviflora Thysanotus tuberosus Common fringe-lily Y Thysanotus tuberosus Subsp. tuberosus Aphanopetalaceae Aphanopetalaceae Aphanopetalum resinosum Gum vine Y Y Y Y Y Apiaceae Apium prostratum var. prostratum Centella asiatica Indian pennywort Y Y Y Y Y Hydrocotyle geraniifolia Forest pennywort Y Y Y Y Y Hydrocotyle laxiflora Stinking pennywort Y Y Y Y Y Hydrocotyle sibthorpioides Sambucus alcale Indian pennywort Y Y Y Y Y Y Y Y Y Y Y Y Y Y Y Y Y Y Y	Adiantum hispidulum	Rough maidenhair		Y		
Pellaea nana Dwarf sickle fern Y Adoxaceae Sambucus australasica Native elderberry Y Anthericaceae Arthropodium spp. Y Caesia parviflora var. Parviflora Thysanotus tuberosus Common fringe-lily Y Thysanotus tuberosus Aphanopetaluseae Aphanopetalum resinosum Gum vine Y Apiaceae Apium prostratum var. Prostratum Centella asiatica Indian pennywort Y Hydrocotyle acutiloba Y Hydrocotyle geraniifolia Forest pennywort Y Hydrocotyle laxiflora Stinking pennywort Y Hydrocotyle sibthorpioides Native elderberry Y Y Y Y Y Y Y Y Y Hydrocotyle sibthorpioides Y Hydrocotyle sibthorpioides	Cheilanthes austrotenuifolia	Rock fern		Υ	Υ	Υ
Adoxaceae Sambucus australasica Native elderberry Y Anthericaceae Arthropodium spp. Y Caesia parviflora var. parviflora Thysanotus tuberosus Common fringe-lily Y Thysanotus tuberosus Aphanopetalaceae Aphanopetalum resinosum Gum vine Y Y Y Y Apiaceae Apianeae Apianeaei Apian	Pellaea falcata	Sickle fern	Y	Υ	Υ	Υ
Sambucus australasica Native elderberry Y Anthericaceae Arthropodium spp. Y Caesia parviflora var. y parviflora Thysanotus tuberosus Common fringe-lily Y Thysanotus tuberosus Y subsp. tuberosus Aphanopetalaceae Aphanopetalum resinosum Gum vine Y Y Y Y Apiaceae Apjum prostratum var. y prostratum Centella asiatica Indian pennywort Y Hydrocotyle acutiloba Y Y Y Hydrocotyle geraniifolia Forest pennywort Y Hydrocotyle laxiflora Stinking pennywort Y Hydrocotyle laxiflora Stinking pennywort Y Hydrocotyle sibthorpioides Arthropodium spp. Y Y Y Y Y Y Y Y Y Hydrocotyle sibthorpioides	Pellaea nana	Dwarf sickle fern	Υ			
Anthericaceae Arthropodium spp. Y Caesia parviflora var. parviflora Thysanotus tuberosus Common fringe-lily Y Thysanotus tuberosus Y Aphanopetalaceae Aphanopetalum resinosum Gum vine Y Y Y Y Apiaceae Apium prostratum var. prostratum Centella asiatica Indian pennywort Y Hydrocotyle acutiloba Forest pennywort Y Hydrocotyle laxiflora Stinking pennywort Y Hydrocotyle laxiflora Stinking pennywort Y Hydrocotyle sibthorpioides Y Y Y Y Y Y Y Y Y Y Y Y Hydrocotyle sibthorpioides	Adoxaceae					
Arthropodium spp. Y Caesia parviflora var. Parviflora Thysanotus tuberosus Common fringe-lily Y Thysanotus tuberosus Y Subsp. tuberosus Aphanopetalaceae Aphanopetalum resinosum Gum vine Y Y Y Y Apiaceae Apium prostratum var. Y Prostratum Centella asiatica Indian pennywort Y Hydrocotyle acutiloba Forest pennywort Y Hydrocotyle laxiflora Stinking pennywort Y Hydrocotyle laxiflora Stinking pennywort Y Hydrocotyle sibthorpioides Y Y Y Y Y Hydrocotyle sibthorpioides	Sambucus australasica	Native elderberry		Υ		
Caesia parviflora var. parviflora Thysanotus tuberosus Common fringe-lily Thysanotus tuberosus Subsp. tuberosus Aphanopetalaceae Aphanopetalum resinosum Gum vine Y Y Apiaceae Apium prostratum var. y prostratum Centella asiatica Indian pennywort Y Hydrocotyle geraniifolia Forest pennywort Y Hydrocotyle laxiflora Stinking pennywort Y Hydrocotyle sibthorpioides Y Y Y Y Y Y Y Y Y Y Y Y Y	Anthericaceae					
Thysanotus tuberosus Common fringe-lily Y Thysanotus tuberosus subsp. tuberosus Aphanopetalaceae Aphanopetalum resinosum Gum vine Y Y Y Apiaceae Apium prostratum var. prostratum Centella asiatica Indian pennywort Y Hydrocotyle acutiloba Forest pennywort Y Hydrocotyle laxiflora Stinking pennywort Y Hydrocotyle sibthorpioides Y Y Y Y Hydrocotyle sibthorpioides	Arthropodium spp.			Υ		
Thysanotus tuberosus subsp. tuberosus Subsp. tuberosus Aphanopetalaceae Aphanopetalum resinosum Gum vine Y Y Y Y Apiaceae Apium prostratum var. Y Prostratum Centella asiatica Indian pennywort Y Daucus glochidiatus Native carrot Y Hydrocotyle acutiloba Y Y Y Y Hydrocotyle geraniifolia Forest pennywort Y Hydrocotyle laxiflora Stinking pennywort Y Y Hydrocotyle sibthorpioides Y Hydrocotyle sibthorpioides	Caesia parviflora var. parviflora		Υ			
Aphanopetalaceae Aphanopetalum resinosum Gum vine Y Y Y Y Apiaceae Apium prostratum var. prostratum Centella asiatica Indian pennywort Y Daucus glochidiatus Native carrot Y Hydrocotyle acutiloba Y Y Y Hydrocotyle geraniifolia Forest pennywort Y Hydrocotyle hirta Hairy pennywort Y Hydrocotyle laxiflora Stinking pennywort Y Hydrocotyle sibthorpioides	Thysanotus tuberosus	Common fringe-lily		Υ		
Aphanopetalum resinosum Gum vine Y Y Y Apiaceae Apium prostratum var. Y prostratum Centella asiatica Indian pennywort Y Daucus glochidiatus Native carrot Y Hydrocotyle acutiloba Y Y Y Hydrocotyle geraniifolia Forest pennywort Y Hydrocotyle hirta Hairy pennywort Y Hydrocotyle laxiflora Stinking pennywort Y Hydrocotyle sibthorpioides Y Y Y Hydrocotyle sibthorpioides	Thysanotus tuberosus subsp. tuberosus		Υ			
Apiaceae Apium prostratum var. prostratum Centella asiatica Indian pennywort Y Daucus glochidiatus Native carrot Y Hydrocotyle acutiloba Y Y Hydrocotyle geraniifolia Forest pennywort Y Hydrocotyle hirta Hairy pennywort Y Hydrocotyle laxiflora Stinking pennywort Y Hydrocotyle sibthorpioides Y	Aphanopetalaceae					
Apium prostratum var. prostratum var. Prostratum Centella asiatica Indian pennywort Y Daucus glochidiatus Native carrot Y Hydrocotyle acutiloba Y Y Y Hydrocotyle geraniifolia Forest pennywort Y Hydrocotyle hirta Hairy pennywort Y Hydrocotyle laxiflora Stinking pennywort Y Hydrocotyle sibthorpioides Y	Aphanopetalum resinosum	Gum vine		Υ	Υ	Υ
Prostratum Centella asiatica Indian pennywort Y Daucus glochidiatus Native carrot Y Hydrocotyle acutiloba Y Y Y Hydrocotyle geraniifolia Forest pennywort Y Hydrocotyle hirta Hairy pennywort Y Y Hydrocotyle laxiflora Stinking pennywort Y Hydrocotyle sibthorpioides Y	Apiaceae					
Daucus glochidiatus Native carrot Y Hydrocotyle acutiloba Y Y Y Y Hydrocotyle geraniifolia Forest pennywort Y Hydrocotyle hirta Hairy pennywort Y Hydrocotyle laxiflora Stinking pennywort Y Hydrocotyle sibthorpioides Y	Apium prostratum var. prostratum		Υ			
Hydrocotyle acutiloba Y Y Y Y Hydrocotyle geraniifolia Forest pennywort Y Hydrocotyle hirta Hairy pennywort Y Y Y Hydrocotyle laxiflora Stinking pennywort Y Y Y Hydrocotyle sibthorpioides Y	Centella asiatica	Indian pennywort		Y		
Hydrocotyle geraniifolia Forest pennywort Y Hydrocotyle hirta Hairy pennywort Y Y Hydrocotyle laxiflora Stinking pennywort Y Y Hydrocotyle sibthorpioides Y	Daucus glochidiatus	Native carrot		Υ		
Hydrocotyle hirta Hairy pennywort Y Y Hydrocotyle laxiflora Stinking pennywort Y Y Hydrocotyle sibthorpioides Y	Hydrocotyle acutiloba		Υ		Υ	Υ
Hydrocotyle laxiflora Stinking pennywort Y Y Y Hydrocotyle sibthorpioides Y	Hydrocotyle geraniifolia	Forest pennywort		Υ		
Hydrocotyle sibthorpioides Y	Hydrocotyle hirta	Hairy pennywort		Y	Υ	
	Hydrocotyle laxiflora	Stinking pennywort	Υ	Υ	Υ	
Hydrocotyle tripartita Pennywort Y	Hydrocotyle sibthorpioides			Υ		
	Hydrocotyle tripartita	Pennywort		Υ		

^{*}Vulnerable: NSW Threatened Species Conservation Act 1995

Family/species	Common name	Bermagui	Mumbulla	Murrah	Tanja
Platysace lanceolata	Shrubby platysace	Υ	Υ	Υ	Υ
Xanthosia atkinsoniana		Υ			
Xanthosia pilosa	Woolly xanthosia		Υ	Υ	
Apocynaceae					
Marsdenia rostrata	Milk vine	Y	Υ	Υ	Υ
Marsdenia suaveolens	Scented marsdenia	Υ	Υ		
Parsonsia straminea	Common silkpod	Y	Υ	Υ	
Tylophora barbata	Bearded tylophora	Y	Υ	Υ	Υ
Araliaceae					
Polyscias murrayi	Pencil cedar		Υ	Υ	
Polyscias sambucifolia	Elderberry panax	Υ	Υ	Υ	Υ
Polyscias sambucifolia subsp. sambucifolia		Υ			
Arecaceae					
Livistona australis	Cabbage palm		Υ	Υ	
Aspleniaceae					
Asplenium australasicum	Bird's nest fern		Υ	Υ	
Asplenium flabellifolium	Necklace fern		Υ		
Asplenium spp.			Υ		
Asteraceae					
Arrhenechthites mixta	Purple fireweed	Υ	Υ	Υ	
Bedfordia arborescens	Blanket leaf		Υ	Υ	Υ
Brachyscome angustifolia var. heterophylla		Υ			
Calomeria amaranthoides	Incense plant		Υ	Υ	
Cassinia aculeata	Dolly bush		Υ	Υ	Υ
Cassinia longifolia			Υ	Υ	
Cassinia trinerva		Υ	Υ	Υ	Υ
Cassinia uncata	Sticky cassinia		Υ		
Coronidium elatum		Y	Υ	Υ	Υ
Coronidium scorpioides	Button everlasting		Υ		
Euchiton involucratus	Star cudweed		Υ	Υ	
Euchiton japonicus		Y	Υ		
Lagenifera stipitata	Blue bottle-daisy	Y	Υ	Υ	
Lagenophora gracilis	Slender lagenophora		Υ		
Lagenophora stipitata	Common lagenophora	Y			
Olearia argophylla	Native musk		Υ	Υ	Υ

Family/species	Common name	Bermagui	Mumbulla	Murrah	Tanja
Olearia lirata	Snowy daisy-bush			Υ	
Olearia ramulosa	Twiggy daisy-bush		Υ	Υ	Υ
Olearia spp.			Υ		
Olearia stellulata			Υ	Υ	Υ
Olearia tomentosa	Toothed daisy-bush		Υ	Υ	Υ
Ozothamnus argophyllus		Υ	Υ	Υ	Υ
Ozothamnus cuneifolius	Wedge everlasting		Υ		
Ozothamnus diosmifolius	White dogwood	Υ	Υ	Υ	Υ
Ozothamnus ferrugineus	Tree everlasting		Υ	Υ	Υ
Ozothamnus obcordatus			Υ		
Ozothamnus obcordatus subsp. major	Grey everlasting		Υ		
Picris angustifolia subsp. angustifolia			Y		
Senecio bipinnatisectus		Υ			
Senecio linearifolius	Fireweed groundsel		Υ	Υ	Υ
Senecio minimus			Υ		
Senecio prenanthoides		Υ			
Senecio velleioides			Υ	Υ	Υ
Sigesbeckia orientalis subsp. orientalis	Indian weed		Υ	Υ	Υ
Vernonia cinerea var. cinerea			Υ	Υ	
Xerochrysum bracteatum	Golden everlasting		Υ	Υ	Υ
Athyriaceae					
Diplazium australe	Austral lady fern		Υ		
Bignoniaceae					
Pandorea pandorana	Wonga wonga vine	Υ	Υ	Υ	Υ
Blechnaceae					
Blechnum cartilagineum	Gristle fern		Υ	Υ	Υ
Blechnum nudum	Fishbone water fern		Υ		
Blechnum patersonii	Strap water fern		Υ	Υ	
Doodia aspera	Prickly rasp fern	Y	Υ	Υ	Υ
Boraginaceae					
Austrocynoglossum latifolium			Υ		
Ehretia acuminata var. acuminata	Koda		Υ		

Family/species	Common name	Bermagui	Mumbulla	Murrah	Tanja
Callitriche muelleri					Υ
Campanulaceae					
Wahlenbergia gracilis	Sprawling bluebell		Υ	Υ	
Wahlenbergia littoricola				Υ	
Wahlenbergia spp.	Bluebell		Υ		Υ
Wahlenbergia stricta	Tall bluebell			Υ	
Wahlenbergia stricta subsp. stricta	Tall bluebell			Υ	
Caryophyllaceae					
Stellaria flaccida		Υ	Υ	Υ	Υ
Casuarinaceae					
Allocasuarina littoralis	Black she-oak	Υ	Υ	Υ	Υ
Allocasuarina spp.			Υ		
Casuarina spp.				Υ	
Chenopodiaceae					
Sarcocornia quinqueflora subsp. quinqueflora		Y			
Suaeda australis		Υ			
Clusiaceae					
Hypericum gramineum	Small St John's wort		Υ	Υ	
Hypericum japonicum		Υ			
Colchicaceae					
Burchardia umbellata	Milkmaids	Υ			
Convolvulaceae					
Calystegia marginata			Υ		
Dichondra repens	Kidney weed	Υ	Υ	Υ	Υ
Wilsonia backhousei*Vulnerable	Narrow-leafed wilsonia	Υ			
Cunoniaceae					
Bauera rubioides	River rose			Υ	
Schizomeria ovata	Crabapple			Υ	
Cyatheaceae					
Cyathea australis	Rough treefern	Υ	Υ	Υ	Υ
Cyperaceae					
Carex appressa	Tall sedge		Υ	Υ	
Carex longebrachiata			Υ	Υ	Υ
Carex polyantha			Υ		
Cyperus lucidus	Leafy flat sedge		Υ		

Family/species	Common name	Bermagui	Mumbulla	Murrah	Tanja
Eleocharis sphacelata	Tall spike rush	Υ			
Gahnia aspera	Rough saw-sedge			Υ	Υ
Gahnia clarkei	Tall saw-sedge		Y	Υ	Υ
Gahnia melanocarpa	Black fruit saw- sedge	Υ	Υ	Υ	Υ
Gahnia radula			Y	Υ	
Gahnia sieberiana	Red-fruit saw-sedge		Y		
Lepidosperma filiforme			Y		
Lepidosperma gunnii		Υ			
Lepidosperma laterale	Variable sword- sedge	Υ	Υ	Υ	Υ
Lepidosperma neesii				Υ	
Lepidosperma urophorum			Y	Υ	Υ
Schoenus maschalinus			Υ		
Schoenus melanostachys			Y		
Schoenus spp.			Y		
Davalliaceae					
Arthropteris tenella					Υ
Rumohra adiantiformis				Υ	
Dennstaedtiaceae					
Dennstaedtia davallioides	Lacy ground fern		Y	Υ	
Histiopteris incisa	Bat's wing fern		Y		
Hypolepis glandulifera	Downy ground fern		Y		
Hypolepis muelleri	Harsh ground fern	Υ		Υ	
Pteridium esculentum	Bracken	Υ	Y	Υ	Υ
Dicksoniaceae					
Calochlaena dubia	Rainbow fern	Υ	Y	Υ	Υ
Dicksonia antarctica	Soft tree fern		Y	Υ	
Dilleniaceae					
Hibbertia aspera	Rough guinea flower	Υ	Y	Υ	Υ
Hibbertia dentata	Twining guinea flower		Υ	Y	Y
Hibbertia empetrifolia subsp. empetrifolia		Υ	Υ	Υ	
Hibbertia obtusifolia	Hoary guinea flower	Υ	Y		
Droseraceae					
Drosera auriculata		Υ	Y		
Dryopteridaceae					
Lastreopsis acuminata	Shiny shield fern		Y		

Family/species	Common name	Bermagui	Mumbulla	Murrah	Tanja
Lastreopsis decomposita	Trim shield fern		Υ		
Lastreopsis microsora subsp. microsora	Creeping shield fern		Υ	Υ	Υ
Elaeocarpaceae					
Elaeocarpus reticulatus	Blueberry ash		Υ	Υ	Υ
Tetratheca thymifolia	Black-eyed Susan	Υ	Υ	Υ	Υ
Ericaceae					
Epacris impressa	Common heath	Υ	Υ	Υ	Υ
Leucopogon juniperinus	Prickly beard-heath		Υ	Υ	Υ
Leucopogon lanceolatus		Υ	Υ	Υ	Υ
Leucopogon lanceolatus var. lanceolatus		Υ	Υ	Υ	
Monotoca scoparia			Υ	Υ	
Euphorbiaceae					
Amperea xiphoclada			Υ		Υ
Amperea xiphoclada var. xiphoclada		Υ			
Beyeria lasiocarpa			Υ	Υ	Υ
Claoxylon australe	Brittlewood		Υ	Υ	Υ
Homalanthus populifolius			Υ	Υ	
Eupomatiaceae					
Eupomatia laurina	Bolwarra		Υ	Υ	Υ
Fabaceae (Caesalpinioideae)					
Cassia spp.			Υ		
Fabaceae (Faboideae)					
Bossiaea obcordata	Spiny bossiaea	Υ	Υ	Υ	Υ
Bossiaea prostrata			Υ		
Bossiaea scolopendria		Υ			
Daviesia mimosoides			Υ	Υ	Υ
Daviesia mimosoides subsp. mimosoides		Υ	Υ	Y	
Daviesia spp.			Υ	Υ	Υ
Daviesia ulicifolia	Gorse bitter pea		Υ	Υ	Υ
Desmodium gunnii	Slender tick-trefoil		Υ	Υ	
Desmodium varians	Slender tick-trefoil	Υ	Υ	Υ	
Glycine clandestina	Twining glycine	Υ	Υ	Υ	Υ
Gompholobium latifolium	Golden glory pea		Υ		
Goodia lotifolia		Y	Y	Υ	Υ

Family/species	Common name	Bermagui	Mumbulla	Murrah	Tanja
Hardenbergia violacea	False sarsaparilla	Υ	Υ	Υ	Υ
Hovea longifolia	Rusty pods		Υ	Υ	
Hovea purpurea			Υ		
Hovea spp.			Υ		
Indigofera australis	Australian indigo	Υ	Υ	Υ	Y
Kennedia rubicunda	Dusky coral pea	Υ	Υ	Υ	Υ
Platylobium formosum			Υ		
Platylobium formosum subsp. formosum		Υ			
Podolobium ilicifolium	Prickly shaggy pea	Υ	Υ	Υ	Y
Pultenaea daphnoides	Large-leaf bush-pea		Υ	Υ	Υ
Pultenaea retusa			Υ	Υ	
Pultenaea villifera				Υ	
Fabaceae (Mimosoideae)					
Acacia cognata	Narrow-leaf bower wattle		Y	Υ	
Acacia falcata			Υ		
Acacia falciformis	Broad-leaved hickory	Υ	Υ	Υ	Υ
Acacia floribunda	White sally	Υ	Υ	Υ	Υ
Acacia georgensis*Vulnerable #Vulnerable	Bega wattle				Y
Acacia implexa	Hickory wattle	Υ	Υ	Υ	Υ
Acacia irrorata subsp. irrorata	Green wattle	Υ		Υ	
Acacia longifolia			Υ	Υ	Υ
Acacia longifolia subsp. longifolia	Sydney golden wattle		Y	Υ	
Acacia mabellae	Mabel's wattle		Υ		
Acacia maidenii	Maiden's wattle				Υ
Acacia mearnsii	Black wattle	Υ	Υ	Υ	Υ
Acacia melanoxylon	Blackwood		Υ	Υ	
Acacia myrtifolia	Red-stemmed wattle		Υ	Υ	
Acacia obtusata	Blunt-leaf wattle		Υ	Υ	
Acacia obtusifolia			Υ	Υ	
Acacia pedina			Υ		
Acacia penninervis	Mountain hickory			Υ	
Acacia rubida	Red-stemmed wattle		Υ		
Acacia silvestris	Bodalla silver wattle			Υ	

Family/species	Common name	Bermagui	Mumbulla	Murrah	Tanja
Acacia suaveolens	Sweet wattle	Υ	Υ		
Acacia subporosa	River wattle		Υ	Υ	
Acacia subtilinervis	Net-veined wattle	Υ			
Acacia terminalis	Sunshine wattle	Υ	Υ	Υ	Υ
Acacia terminalis subsp. angustifolia				Υ	
Acacia ulicifolia	Prickly moses	Υ	Υ	Υ	Υ
Geraniaceae					
Geranium homeanum			Υ	Υ	
Geranium potentilloides var. potentilloides			Y		
Pelargonium inodorum			Υ		
Gleicheniaceae					
Sticherus lobatus	Spreading shield fern			Υ	
Goodeniaceae					
Coopernookia barbata	Purple goodenia		Υ	Υ	Υ
Goodenia hederacea	Ivy goodenia		Υ		
Goodenia ovata	Hop goodenia	Υ	Υ	Υ	Υ
Goodenia spp.			Υ		
Scaevola ramosissima	Purple fan-flower		Υ	Υ	Υ
Haloragaceae					
Gonocarpus tetragynus	Poverty raspwort		Υ		Υ
Gonocarpus teucrioides	Germander raspwort	Υ	Υ	Υ	
Haloragis exalata subsp. exalata var. exalata				Υ	
Iridaceae					
Libertia paniculata	Branching grass-flag		Υ	Υ	Υ
Patersonia glabrata	Leafy purple-flag	Υ	Υ	Υ	
Juncaceae					
Juncus kraussii subsp. australiensis	Sea rush	Υ			
Juncus pauciflorus			Υ		
Juncus planifolius			Υ		
Lamiaceae					
Plectranthus parviflorus			Υ	Υ	Y
Prostanthera incana	Velvet mint-bush		Υ		
Prostanthera incisa	Cut-leaved mint- bush	Υ		Υ	

Family/species	Common name	Bermagui	Mumbulla	Murrah	Tanja
Prostanthera lasianthos	Victorian Christmas bush		Υ	Υ	Y
Prostanthera spp.			Υ	Υ	
Scutellaria mollis	Soft skullcap		Υ		
Lauraceae					
Cassytha pubescens	Downy dodder-laurel	Υ	Υ	Υ	Υ
Lindsaeaceae					
Lindsaea linearis	Screw fern		Υ		
Lindsaea microphylla	Lacy wedge fern		Υ	Υ	
Lobeliaceae					
Pratia purpurascens	Whiteroot	Υ	Υ	Υ	Υ
Loganiaceae					
Logania albiflora					Υ
Logania pusilla		Υ	Υ	Υ	
Mitrasacme polymorpha		Υ			
Lomandraceae					
Lomandra confertifolia	Mat-rush		Υ		
Lomandra confertifolia subsp. leptostachya			Υ		
Lomandra confertifolia subsp. rubiginosa			Υ	Υ	Υ
Lomandra confertifolia subsp. similis		Υ	Υ	Υ	Y
Lomandra cylindrica		Υ		Υ	
Lomandra filiformis	Wattle matt-rush		Υ	Υ	
Lomandra filiformis subsp. coriacea	Wattle matt-rush		Υ		
Lomandra filiformis subsp. filiformis		Υ			
Lomandra filiformis subsp. flavior	Wattle matt-rush		Υ		
Lomandra glauca	Pale mat-rush		Υ	Υ	
Lomandra longifolia	Spiny-headed mat- rush	Υ	Υ	Υ	Υ
Lomandra multiflora subsp. multiflora	Many-flowered mat- rush	Υ	Υ	Y	Υ
Loranthaceae					
Amyema congener subsp. congener			Υ	Υ	Y
Amyema pendula			Y	Υ	Υ

Family/species	Common name	Bermagui	Mumbulla	Murrah	Tanja
Luzuriagaceae					
Eustrephus latifolius	Wombat berry	Υ	Υ	Υ	Υ
Geitonoplesium cymosum	Scrambling lily	Υ	Υ	Υ	Υ
Malvaceae					
Brachychiton populneus	Kurrajong		Υ	Υ	Υ
Commersonia fraseri	Brush kurrajong		Υ	Υ	Υ
Lasiopetalum ferrugineum			Υ	Υ	
Lasiopetalum macrophyllum	Shrubby velvet-bush		Υ		
Lasiopetalum spp.			Υ		
Meliaceae					
Synoum glandulosum subsp. glandulosum	Scentless rosewood		Υ	Υ	
Menispermaceae					
Sarcopetalum harveyanum	Pearl vine		Υ	Υ	Y
Stephania japonica	Snake vine				Y
Stephania japonica var. discolor	Snake vine		Y	Υ	Y
Monimiaceae					
Doryphora sassafras	Sassafras		Υ	Υ	Y
Hedycarya angustifolia	Native mulberry		Υ	Υ	
Moraceae					
Ficus coronata	Creek sandpaper fig		Υ	Υ	Υ
Ficus rubiginosa	Port Jackson fig				Υ
Myoporaceae					
Myoporum bateae			Υ	Υ	
Myoporum insulare	Common boobialla		Υ	Υ	
Myrsinaceae					
Myrsine howittiana	Brush muttonwood		Υ	Υ	Υ
Myrtaceae					
Acmena smithii	Lilly pilly		Υ	Υ	Υ
Angophora floribunda	Rough-barked apple	Υ	Υ	Υ	Υ
Backhousia myrtifolia	Grey myrtle		Υ	Υ	
Callistemon citrinus	Crimson bottlebrush		Υ		
Corymbia gummifera	Red bloodwood	Υ			
Corymbia maculata	Spotted gum	Υ		Υ	
Darwinia camptostylis			Υ		
Eucalyptus agglomerata	Blue-leaved stringybark		Υ	Υ	Y

Family/species	Common name	Bermagui	Mumbulla	Murrah	Tanja
Eucalyptus baueriana	Blue box	Y	Υ	Υ	Υ
Eucalyptus bosistoana	Coast grey box		Υ	Υ	Υ
Eucalyptus botryoides	Bangalay	Υ	Υ	Υ	
Eucalyptus cypellocarpa	Monkey gum	Υ	Υ	Υ	Υ
Eucalyptus elata	River peppermint	Y	Υ	Υ	
Eucalyptus globoidea	White stringybark	Y	Υ	Υ	Υ
Eucalyptus longifolia	Woollybutt	Υ	Υ	Υ	Υ
Eucalyptus maidenii	Maiden's gum		Υ		
Eucalyptus muelleriana	Yellow stringybark	Y	Υ	Υ	Υ
Eucalyptus pilularis	Blackbutt		Υ		
Eucalyptus pseudoglobulus	Bastard eurabbie		Υ		
Eucalyptus radiata subsp. radiata		Υ		Υ	
Eucalyptus sieberi	Silvertop ash	Υ	Υ	Υ	Υ
Eucalyptus smithii	Ironbark peppermint		Υ	Υ	Υ
Eucalyptus spp.			Υ	Υ	Υ
Eucalyptus tereticornis	Forest red gum		Υ		
Eucalyptus tricarpa		Υ	Υ	Υ	Υ
Kunzea ambigua	Tick bush		Υ		
Leptospermum continentale	Prickly tea-tree		Υ		
Leptospermum emarginatum	Twin-flower tea-tree		Υ		
Leptospermum juniperinum	Prickly tea-tree		Υ		
Leptospermum polygalifolium subsp. polygalifolium				Υ	
Leptospermum trinervium	Slender tea-tree	Υ	Υ	Υ	
Melaleuca ericifolia	Swamp paperbark		Υ		
Melaleuca squarrosa	Scented paperbark		Υ		
Sannantha pluriflora			Υ	Υ	
Tristaniopsis collina	Mountain water gum			Υ	
Tristaniopsis laurina	Kanooka		Υ	Υ	
Oleaceae					
Notelaea venosa	Veined mock-olive	Υ	Υ	Υ	Υ
Orchidaceae					
Acianthus exsertus	Mosquito orchid		Υ		
Calochilus paludosus	Red beard orchid	Y			
Cymbidium suave	Snake orchid		Y	Υ	Υ
Dendrobium pugioniforme	Dagger orchid		Υ		

Dendrobium speciosum Rock lily Y Y Y Dipodium punctatum Y Y Y Plectorrhiza tridentata Tangle orchid Y Y Pletrostylis parvillora Tiny greenhood Y Y Sarcochilus australis Butterfly orchid Y Y Sarcochilus falcatus Orange blossom orchid Y Y Sarcochilus parvillorus Lawyer orchid Y Y Sarcochilus parvillorus Dotted sun orchid Y Y Sarcochilus parvillorus Lawyer orchid Y Y Oxalis sexilis Y Y Y Oxalis parvillorus Parvilanta Y Y Y Passiflora cinnabarina Red passionfruit Y <td< th=""><th>Family/species</th><th>Common name</th><th>Bermagui</th><th>Mumbulla</th><th>Murrah</th><th>Tanja</th></td<>	Family/species	Common name	Bermagui	Mumbulla	Murrah	Tanja
Dipodium variegatum	Dendrobium speciosum	Rock lily		Y	Y	Υ
Plectorrhiza tridentata Tangle orchid Y Y Pterostylis parvillora Tiny greenhood Y Sarcochilus australis Butterlly orchid Y Sarcochilus falcatus Orange blossom orchid Y Sarcochilus parvillorus Lawyer orchid Y Thelymitra ixioides var. Dotted sun orchid Y Thelymitra ixioides var. Dotted sun orchid Y Sarcochilus parvillorus Lawyer orchid Y Thelymitra ixioides var. Dotted sun orchid Y Sarcochilus parvillorus V Sarcochilus parvillorus Lawyer orchid Y Thelymitra ixioides var. Dotted sun orchid Y Sarcochilus parvillorus V Sarcochilus Sarcochilus V Sarcochilus parvillorus V Sarcochilus Sarcochilus V Sarcochilus Sarcoc	Dipodium punctatum			Υ		
Pterostylis parvillora Sarcochilus australis Butterfly orchid Y Sarcochilus falcatus Orange blossom orchid Sarcochilus parvillorus Lawyer orchid Y Thelymitra ixioides var. ixioides var. ixioides Oxalis chnoodes Oxalis chnoodes Oxalis perennans Oxalis spp. Passifloraceae Passiflora cinnabarina Red passionfruit Y Y Y Phormiaceae Dianella caerulea var. caerulea Dianella revoluta Blueberry lily Dianella revoluta Stypandra glauca Nodding blue lily Y Y Y Phyllanthaceae Breynia oblongifolia Coffee bush Y Poranthera microphylla Small poranthera Y Pittosporum multiflorum Orange thorn V Surios Sarcochilus y y y y y y y y y y y y y y y y y y y	Dipodium variegatum			Υ		
Sarcochilus australis Sarcochilus falcatus Orange blossom orchid Sarcochilus parviflorus Lawyer orchid Y Thelymitra ixioides var. ixioides var. ixioides Oxalidaceae Oxalis chnoodes Oxalis exilis Oxalis perennans Oxalis spp. Oxalis acaulea Blue flax-lily V Y Y Phormiaceae Dianella caerulea Dianella caerulea Dianella revoluta Blueberry lily Dianella revoluta var. revoluta var. revoluta Stypandra glauca Nodding blue lily Y Y Y Phyllanthaceae Breynia oblongifolia Coffee bush Y Phyllanthus gunnii Coffee bush Y Phyllanthus hirtellus Thyme spurge Y Poranthera microphylla Small poranthera Y Pittosporaceae Buseria spinosa subsp. Bursaria spinosa subsp. Bursaria spinosa subsp. Bursaria spinosa subsp. Bursaria spinosa subsp. Buttosporum revolutum Rough fruit Y Y Y Y Y Y Y Y Y Y Y Y Y Y Y Y Y Y Y	Plectorrhiza tridentata	Tangle orchid		Υ	Υ	
Sarcochilus falcatus Orange blossom orchid Sarcochilus parviflorus Lawyer orchid Y Thelymitra ixioides var. ixioides var. ixioides Oxalidaceae Oxalidaceae Oxalis chnoodes Oxalis perennans Oxalis perennans Oxalis spp. Y Y Y Passiflora cinnabarina Red passionfruit Y Y Y Phormiaceae Dianella caerulea Blue flax-lily Y Y Y Y Pintosporum multiflorum Pittosporum multiflorum Porange thorn V Y Y Y Y Y Y Y Y Y Y Y Y Y Y Y Y Y Y	Pterostylis parviflora	Tiny greenhood		Υ		
Sarcochilus parvillorus Lawyer orchid Y Thelymitra ixioides var. ixioides var. ixioides Oxalidaceae Oxalis chnoodes Oxalis exilis Oxalis perennans Oxalis spp. Passifloraceae Passiflora cinnabarina Red passionfruit Y Y Y Phormiaceae Dianella caerulea Dianella caerulea var. caerulea Dianella revoluta Blue flax-lily Y Y Phyllanthaceae Breynia oblongifolia Coffee bush Y Y Y Y Phyllanthus gunnii Thyme spurge Y Poranthera microphylla Small poranthera Y Y Y Y Y Y Y Y Y Y Y Y Y Y Y Y Y Y Y	Sarcochilus australis	Butterfly orchid		Υ		
Thelymitra ixioides var. ixioides Oxalidaceae Oxalis chnoodes Oxalis exilis Oxalis perennans Oxalis spp. Passifloraceae Passiflora cinnabarina Red passionfruit Y Y Phormiaceae Dianella caerulea Blue flax-lily Y Y Y Dianella revoluta Blueberry lily Y Dianella revoluta var. caerulea Stypandra glauca Nodding blue lily Y Phyllanthaceae Breynia oblongifolia Coffee bush Y Phyllanthus gunnii Thyme spurge Y Poranthera microphylla Small poranthera Hairy apple berry V V Pittosporacea Buethorn in y Y Y Y Y Y Y Y Y Y Y Y Y Y	Sarcochilus falcatus			Υ		
ixioides Oxalidaceae Oxalis chnoodes	Sarcochilus parviflorus	Lawyer orchid		Υ		
Oxalis chinoodes Oxalis exilis Oxalis perennans Y Oxalis perennans Y Oxalis perennans Y Oxalis spp. Passifloraceae Passiflora cinnabarina Red passionfruit Y Phormiaceae Dianella caerulea Blue flax-lily Y Y Y Phormiaceae Dianella revoluta Blueberry lily Y Y Y Pianella revoluta A blue flax lily Y Phyllanthaceae Breynia oblongifolia Coffee bush Y Phyllanthus gunnii Y Phyllanthus hirtellus Thyme spurge Poranthera microphylla Small poranthera Y Y Y Y Y Y Y Y Y Y Y Y Y		Dotted sun orchid	Y			
Oxalis exilis Oxalis perennans Y Y Y Oxalis perennans Y Y Y Passifloraceae Passiflora cinnabarina Red passionfruit Y Y Phormiaceae Dianella caerulea Blue flax-lily Y Y Y Dianella caerulea var. caerulea Blueberry lily Y Y Y Dianella revoluta Blueberry lily Y Y Y Phyllanthaceae Breynia oblongifolia Coffee bush Y Y Y Y Y Phyllanthus gunnii Y Poranthera microphylla Small poranthera Y Pittosporaceae Billardiera scandens Hairy apple berry Y Y Bursaria spinosa Native blackthorn Lasiophylla Pittosporum multiflorum Prevolutum Rough fruit Y Y Y Y Y Y Y Y Y Y Y Y Y Y Y Y Y Y Y	Oxalidaceae					
Oxalis perennans Oxalis spp. Passifloraceae Passiflora cinnabarina Red passionfruit Y Y Phormiaceae Dianella caerulea Blue flax-lily Y Y Y Y Dianella caerulea var. caerulea Blueberry lily Y Dianella revoluta Blueberry lily Y Y Y Dianella revoluta Blueberry lily Y Y Y Phyllanthaceae Stypandra glauca Nodding blue lily Y Y Y Y Y Y Y Y Phyllanthus gunnii Y Poranthera microphylla Small poranthera Y Poranthera microphylla Small poranthera Y Pursaria spinosa Native blackthorn Sursaria spinosa subsp. Native blackthorn	Oxalis chnoodes				Υ	
Oxalis spp. Y Y Passifloraceae Passiflora cinnabarina Red passionfruit Y Y Phormiaceae Dianella caerulea Blue flax-lily Y Y Y Y Dianella caerulea var. caerulea Dianella revoluta Blueberry lily Y Y Y Dianella revoluta var. revoluta Stypandra glauca Nodding blue lily Y Y Phyllanthaceae Breynia oblongifolia Coffee bush Y Y Y Phyllanthus gunnii Y Y Phyllanthus hirtellus Thyme spurge Y Poranthera microphylla Small poranthera Y Y Bursaria spinosa Native blackthorn Y Y Y Bursaria spinosa subsp. Native blackthorn Y Y Pittosporum multiflorum Orange thorn Y Y Pittosporum revolutum Rough fruit Y Y Y Pittosporum revolutum Rough fruit Y Y Y Pittosporum revolutum Rough fruit Y Y Y	Oxalis exilis			Υ	Υ	
Passifloraceae Passiflora cinnabarina Red passionfruit Y Y Phormiaceae Dianella caerulea Blue flax-lily Y Y Y Y Dianella caerulea var. caerulea Dianella revoluta Blueberry lily Y Y Y Dianella revoluta var. revoluta Var. revoluta Stypandra glauca Nodding blue lily Y Y Phyllanthaceae Breynia oblongifolia Coffee bush Y Y Y Phyllanthus gunnii Y Y Y Phyllanthus hirtellus Thyme spurge Y Poranthera microphylla Small poranthera Y Y Bursaria spinosa Native blackthorn Y Y Y Bursaria spinosa subsp. Native blackthorn Y Y Pittosporum multiflorum Orange thorn Y Y Pittosporum revolutum Rough fruit Y Y Y Pittosporum revolutum Rough fruit Y Y Y	Oxalis perennans			Υ	Υ	
Passiflora cinnabarina Red passionfruit Y Y Phormiaceae Dianella caerulea Blue flax-lily Y Y Y Y Y Dianella caerulea var. caerulea Dianella revoluta Blueberry lily Y Y Y Dianella revoluta var. A blue flax lily Y Phyllanthaceae Breynia oblongifolia Coffee bush Y Y Y Phyllanthus gunnii Y Y Y Phyllanthus hirtellus Thyme spurge Y Poranthera microphylla Small poranthera Y Y Pittosporaceae Billardiera scandens Hairy apple berry Y Y Y Y Bursaria spinosa subsp. lasiophylla Pittosporum multiflorum Orange thorn Y Y Y Pittosporum revolutum Rough fruit Y Y Y Y Pittosporum revolutum Rough fruit Y Y Y Y	Oxalis spp.			Υ		Υ
Phormiaceae Dianella caerulea Blue flax-lily Y Y Y Y Y Dianella caerulea var. caerulea Dianella revoluta Blueberry lily Y Dianella revoluta var. revoluta A blue flax lily Y Y Y Y Phyllanthaceae Breynia oblongifolia Coffee bush Y Y Y Y Y Y Phyllanthus gunnii Y Poranthera microphylla Small poranthera Y Y Y Pittosporaceae Billardiera scandens Hairy apple berry Y Bursaria spinosa Native blackthorn lasiophylla Pittosporum multiflorum Crange thorn Y Y Y Y Y Pittosporum revolutum Rough fruit Y Y Y Y Y Y Y Y Y Y Y Y Y Y Y Y Y Y Y	Passifloraceae					
Dianella caerulea Blue flax-lily Y Y Y Y Y Dianella caerulea var. caerulea Dianella revoluta Blueberry lily Y Dianella revoluta var. revoluta Stypandra glauca Nodding blue lily Y Y Y Phyllanthaceae Breynia oblongifolia Coffee bush Y Y Y Y Phyllanthus gunnii Y Y Y Y Phyllanthus hirtellus Thyme spurge Y Poranthera microphylla Small poranthera Y Y Y Y Sursaria spinosa Native blackthorn Y Pittosporum multiflorum Y Pittosporum revolutum Rough fruit Y Y Y Y Y Y Y Y Y Y Y Y Y Y Y Y Y Y Y	Passiflora cinnabarina	Red passionfruit		Υ	Υ	
Dianella caerulea var. caerulea Dianella revoluta Blueberry lily Y Y Dianella revoluta var. revoluta Stypandra glauca Nodding blue lily Y Phyllanthaceae Breynia oblongifolia Coffee bush Y Y Y Y Phyllanthus gunnii Y Poranthera microphylla Small poranthera Y Pittosporaceae Billardiera scandens Hairy apple berry Bursaria spinosa Native blackthorn Y Pittosporum multiflorum Orange thorn Y Y Y Y Y Y Y Y Y Y Y Y Y	Phormiaceae					
caerulea Dianella revoluta Blueberry lily Y Y Dianella revoluta var. revoluta A blue flax lilly Y Y Stypandra glauca Nodding blue lily Y Y Phyllanthaceae Breynia oblongifolia Coffee bush Y Y Y Phyllanthus gunnii Y Y Y Poranthera microphylla Small poranthera Y Y Pittosporaceae Billardiera scandens Hairy apple berry Y Y Y Bursaria spinosa Native blackthorn Y Y Pittosporum multiflorum Orange thorn Y Y Y Pittosporum revolutum Rough fruit Y Y Y Y	Dianella caerulea	Blue flax-lily	Υ	Υ	Υ	Υ
Dianella revoluta var. revoluta Stypandra glauca Nodding blue lily Y Phyllanthaceae Breynia oblongifolia Coffee bush Y Y Y Phyllanthus gunnii Y Y Y Phyllanthus hirtellus Thyme spurge Y Poranthera microphylla Small poranthera Y Y Y Pittosporaceae Billardiera scandens Hairy apple berry Y Y Y Y Bursaria spinosa Native blackthorn Y Pittosporum multiflorum Orange thorn Y Y Y Y Y Y Y Y Y Pittosporum revolutum Rough fruit Y Y Y Y Y Y Y Y Y Y Y Y Y			Y	Y	Υ	
Stypandra glauca Nodding blue lily Y Y Phyllanthaceae Y Y Y Breynia oblongifolia Coffee bush Y Y Y Phyllanthus gunnii Y Y Y Y Phyllanthus hirtellus Thyme spurge Y Y Poranthera microphylla Small poranthera Y Y Pittosporaceae Hairy apple berry Y Y Y Y Bursaria spinosa Native blackthorn Y Y Y Bursaria spinosa subsp. lasiophylla Native blackthorn Y Y Pittosporum multiflorum Orange thorn Y Y Pittosporum revolutum Rough fruit Y Y Y Y	Dianella revoluta	Blueberry lily			Υ	Υ
Phyllanthaceae Breynia oblongifolia Coffee bush Y Y Y Phyllanthus gunnii Y Y Y Phyllanthus hirtellus Thyme spurge Y Y Poranthera microphylla Small poranthera Y Y Pittosporaceae Billardiera scandens Hairy apple berry Y Y Y Y Bursaria spinosa Native blackthorn Y Y Y Y Bursaria spinosa subsp. lasiophylla Native blackthorn Y Y Y Pittosporum multiflorum Orange thorn Y Y Y Pittosporum revolutum Rough fruit Y Y Y Y		A blue flax lily			Υ	
Breynia oblongifolia Coffee bush Y Y Y Phyllanthus gunnii Y Y Y Phyllanthus hirtellus Thyme spurge Y Poranthera microphylla Small poranthera Y Y Y Pittosporaceae Billardiera scandens Hairy apple berry Y Y Y Y Y Bursaria spinosa Native blackthorn Y Y Y Pittosporum multiflorum Orange thorn Y Y Y Y Y Y Y Pittosporum revolutum Rough fruit Y Y Y Y Y Y Y Y Y Y Y Y Y Y Y Y Y Y Y	Stypandra glauca	Nodding blue lily		Υ	Υ	
Phyllanthus gunnii Phyllanthus hirtellus Thyme spurge Y Poranthera microphylla Small poranthera Y Y Pittosporaceae Billardiera scandens Hairy apple berry Y Y Y Bursaria spinosa Native blackthorn Y Pittosporum multiflorum Orange thorn Y Pittosporum revolutum Rough fruit Y Y Y Y Y Y Y Y Y Y Y Y Y	Phyllanthaceae					
Phyllanthus hirtellus Thyme spurge Y Poranthera microphylla Small poranthera Y Y Pittosporaceae Billardiera scandens Hairy apple berry Y Y Y Y Y Sursaria spinosa Native blackthorn Y Sursaria spinosa subsp. Native blackthorn Y Pittosporum multiflorum Orange thorn Y Y Y Y Pittosporum revolutum Rough fruit Y Y Y Y	Breynia oblongifolia	Coffee bush		Υ	Υ	Υ
Poranthera microphylla Small poranthera Y Y Pittosporaceae Billardiera scandens Hairy apple berry Y Y Y Y Bursaria spinosa Native blackthorn Y Y Bursaria spinosa subsp. Native blackthorn Y Pittosporum multiflorum Orange thorn Y Y Pittosporum revolutum Rough fruit Y Y Y	Phyllanthus gunnii			Υ	Υ	Υ
Pittosporaceae Billardiera scandens Hairy apple berry Y Y Y Y Y Bursaria spinosa Native blackthorn Y Y Y Bursaria spinosa subsp. Native blackthorn Y Pittosporum multiflorum Orange thorn Y Y Pittosporum revolutum Rough fruit Y Y Y Y	Phyllanthus hirtellus	Thyme spurge		Υ		
Billardiera scandens Hairy apple berry Y Y Y Y Bursaria spinosa Native blackthorn Y Y Y Bursaria spinosa subsp. Native blackthorn Y Pittosporum multiflorum Orange thorn Y Y Pittosporum revolutum Rough fruit Y Y Y Y	Poranthera microphylla	Small poranthera	Υ	Υ		
Bursaria spinosa Native blackthorn Y Y Y Bursaria spinosa subsp. Native blackthorn Y lasiophylla Pittosporum multiflorum Orange thorn Y Y Pittosporum revolutum Rough fruit Y Y Y Y	Pittosporaceae					
Bursaria spinosa subsp. Native blackthorn Y lasiophylla Pittosporum multiflorum Orange thorn Y Y Pittosporum revolutum Rough fruit Y Y Y Y	Billardiera scandens	Hairy apple berry	Υ	Υ	Υ	Υ
lasiophylla Pittosporum multiflorum Orange thorn Y Y Pittosporum revolutum Rough fruit Y Y Y Y	Bursaria spinosa	Native blackthorn		Υ	Υ	Υ
Pittosporum revolutum Rough fruit Y Y Y Y		Native blackthorn			Υ	
	Pittosporum multiflorum	Orange thorn		Υ	Υ	
	Pittosporum revolutum		Υ	Υ	Υ	Υ

Family/species	Common name	Bermagui	Mumbulla	Murrah	Tanja
Pittosporum undulatum	Sweet pittosporum	Υ	Υ	Υ	Y
Rhytidosporum procumbens		Υ	Υ		
Plantaginaceae					
Plantago debilis	Shade plantain		Υ		
Veronica calycina	Hairy speedwell				Υ
Veronica notabilis	Forest speedwell			Υ	
Veronica plebeia	Trailing speedwell		Υ		Υ
Plumbaginaceae					
Limonium australe	Native sea lavender	Υ			
Poaceae					
Anisopogon avenaceus	Oat speargrass		Υ		
Austrostipa pubescens			Υ		
Austrostipa stipoides	Coast spear-grass	Υ			
Austrostipa verticillata	Slender bamboo grass	Υ			
Cymbopogon refractus	Barbed wire grass			Υ	
Deyeuxia monticola var. monticola		Υ			
Dichelachne micrantha	Shorthair plumegrass			Υ	
Dichelachne rara		Υ	Υ		
Echinopogon caespitosus	Bushy hedgehog- grass			Υ	
Echinopogon ovatus	Forest hedgehog grass		Υ	Υ	
Entolasia marginata	Bordered panic	Υ	Υ	Υ	
Entolasia stricta	Wiry panic	Υ	Υ	Υ	
Hierochloe rariflora	Scented holygrass		Υ		
Imperata cylindrica	Blady grass		Υ	Υ	
Microlaena stipoides	Weeping grass		Υ	Υ	Υ
Microlaena stipoides var. stipoides	Weeping grass	Υ	Υ	Υ	
Oplismenus aemulus			Υ		
Oplismenus imbecillis		Y	Υ	Υ	Y
Panicum simile	Two-colour panic			Υ	
Poa affinis			Υ		
Poa ensiformis	Purple-sheathed tussock-grass	Υ	Y	Y	
Poa labillardierei var. labillardierei	Tussock	Υ	Y	Υ	Υ

Family/species	Common name	Bermagui	Mumbulla	Murrah	Tanja
Poa meionectes		Υ	Υ	Υ	Υ
Poa sieberiana var. sieberiana	Snowgrass		Υ		
Poa tenera	Slender tussock- grass			Υ	
Rytidosperma longifolium	Long-leaved wallaby grass		Υ	Υ	
Rytidosperma pallidum	Silvertop wallaby grass	Υ	Υ	Υ	Y
Rytidosperma pilosum	Smooth-flowered Wallaby grass	Υ	Υ		
Rytidosperma racemosum	Wallaby grass		Υ		
Sporobolus virginicus		Υ			
Tetrarrhena juncea	Wiry ricegrass		Υ	Υ	
Themeda triandra		Υ	Υ	Υ	Υ
Zoysia macrantha	Prickly couch				Υ
Polygalaceae					
Comesperma volubile			Υ	Υ	
Polygonaceae					
Rumex brownii	Swamp dock		Υ		
Polypodiaceae					
Microsorum pustulatum	Kangaroo fern		Υ		
Microsorum scandens	Fragrant fern		Υ	Υ	
Pyrrosia rupestris	Rock felt fern		Υ	Υ	Υ
Proteaceae					
Banksia serrata	Old-man banksia	Υ	Υ		
Banksia spinulosa var. spinulosa		Υ		Υ	
Hakea eriantha				Υ	
Hakea macraeana	Willow needlewood		Υ	Υ	Y
Hakea sericea	Needlebush		Υ		
Hakea spp.			Υ		
Lomatia ilicifolia	Holly Iomatia	Υ	Υ	Υ	
Lomatia myricoides	River Iomatia		Υ	Υ	
Persoonia linearis	Narrow-leaved geebung	Y	Y	Y	Y
Pteridaceae					
Cheilanthes sieberi subsp. sieberi	Rock fern	Υ			
Pteris tremula	Tender brake		Υ		Υ

Family/species	Common name	Bermagui	Mumbulla	Murrah	Tanja
Pteris umbrosa	Jungle brake		Υ		
Ranunculaceae					
Clematis aristata	Old man's beard		Υ	Υ	Υ
Clematis glycinoides	Headache vine	Υ	Υ	Υ	Υ
Clematis glycinoides var. glycinoides			Υ	Υ	
Ranunculus plebeius	Forest buttercup		Υ		
Rhamnaceae					
Pomaderris aspera	Hazel pomaderris		Υ	Υ	Υ
Pomaderris cinerea			Υ	Υ	Υ
Pomaderris elliptica subsp. elliptica			Υ	Υ	Υ
Pomaderris ferruginea			Υ	Υ	Υ
Pomaderris intermedia			Υ		
Pomaderris lanigera	Woolly pomaderris		Υ	Υ	
Pomaderris ligustrina	Privet pomaderris			Υ	
Ripogonaceae					
Ripogonum album	White supplejack		Υ		Υ
Rosaceae					
Acaena novae-zelandiae	Bidgee-widgee		Υ		
Rubus moluccanus var. trilobus	Molucca bramble		Υ	Υ	
Rubus parvifolius	Native raspberry	Y	Υ	Υ	Υ
Rubus rosifolius	Rose-leaf bramble	Υ	Υ	Υ	Υ
Rubiaceae					
Coprosma quadrifida	Prickly currant bush	Υ	Υ	Υ	Υ
Galium binifolium			Υ	Υ	
Galium leiocarpum		Υ	Υ		
Galium liratum			Υ		
Morinda jasminoides	Sweet morinda	Υ	Υ	Υ	Υ
Opercularia aspera	Coarse stinkweed	Υ	Υ		
Opercularia diphylla	Stinkweed			Υ	
Opercularia hispida	Hairy stinkweed		Υ		
Opercularia varia	Variable stinkweed	Y	Υ	Υ	
Pomax umbellata	Pomax	Y	Υ	Υ	
Psychotria Ioniceroides	Hairy psychotria		Y	Υ	Υ
Rutaceae					
Acronychia oblongifolia	White aspen		Υ	Υ	Υ

Family/species	Common name	Bermagui	Mumbulla	Murrah	Tanja
Correa baeuerlenii Vulnerable #Vulnerable	Chef's cap correa		Υ	Υ	
Correa reflexa	Native fuschia	Y	Y	Υ	Υ
Correa reflexa var. reflexa	Native fuschia	Υ	Υ	Υ	
Crowea exalata subsp. exalata			Υ		Y
Leionema carruthersii			Y		
Leionema coxii			Υ		
Philotheca trachyphylla	Rock waxflower		Υ	Υ	Υ
Zieria smithii	Sandfly zieria		Y	Υ	Υ
Santalaceae					
Exocarpos cupressiformis	Cherry ballart		Υ	Υ	Υ
Exocarpos strictus	Dwarf cherry		Υ	Υ	Υ
Leptomeria acida	Sour currant bush			Υ	
Santalum obtusifolium	Sandalwood		Υ		
Sapindaceae					
Alectryon subcinereus	Wild quince		Υ		Υ
Dodonaea triquetra	Large-leaf hop-bush	Υ	Υ	Υ	Υ
Dodonaea truncatiales	Angular hop-bush		Υ	Υ	
Scrophulariaceae					
Gratiola peruviana	Australian brooklime		Υ		
Smilacaceae					
Smilax australis	Lawyer vine	Υ	Υ	Υ	Υ
Solanaceae					
Solanum aviculare	Kangaroo apple		Υ	Υ	Υ
Solanum brownii	Violet nightshade		Υ		
Solanum prinophyllum	Forest nightshade		Υ	Υ	Υ
Solanum pungetium	Eastern nightshade		Υ	Υ	Υ
Solanum stelligerum	Devil's needles		Υ	Υ	
Symplocaceae					
Symplocos thwaitesii	Buff hazelwood		Υ		
Thymelaeaceae					
Pimelea axiflora			Y	Υ	Υ
Pimelea axiflora subsp. axiflora			Υ	Υ	Y
Pimelea linifolia subsp. linifolia		Υ		Υ	

Murrah Flora Reserves Draft Final Working Plan

Family/species	Common name	Bermagui	Mumbulla	Murrah	Tanja
Ulmaceae					
Trema tomentosa var. aspera	Native peach		Υ	Υ	Υ
Urticaceae					
Dendrocnide excelsa	Giant stinging tree		Υ		
Urtica incisa	Stinging nettle		Υ	Υ	
Uvulariaceae					
Schelhammera undulata		Υ	Υ	Υ	Υ
Violaceae					
Melicytus dentatus	Tree violet		Υ	Υ	
Viola banksii			Υ		Υ
Viola hederacea	Ivy-leaved violet	Υ	Υ	Υ	
Vitaceae					
Cissus antarctica	Water vine			Υ	
Cissus hypoglauca	Giant water vine		Υ	Υ	Υ
Xanthorrhoeaceae					
Xanthorrhoea concava		Υ	Υ	Υ	
Xanthorrhoea resinosa		Υ	Y	Υ	Υ
Zamiaceae					
Macrozamia communis	Burrawang	Υ	Υ	Υ	
Zosteraceae					
Zostera muelleri subsp. capricorni		Υ			

Appendix 2: Native animal list

Source: *NSW BioNet: Atlas of NSW Wildlife* (OEH 2016a). Atlas data come from a number of sources and are only indicative; the data cannot be considered a comprehensive inventory and may contain errors and omissions.

[^] List of Migratory Species s.209 Environment Protection and Biodiversity Conservation Act 1999

Class/species	Common name	Bermagui	Mumbulla	Murrah	Tanja
Amphibia					
Crinia signifera	Common eastern froglet		Υ	Y	
Heleioporus australiacus *Vulnerable	Giant burrowing frog			Υ	
Limnodynastes dumerilii	Eastern banjo frog			Υ	
Limnodynastes peronii	Brown-striped frog		Υ	Υ	
Limnodynastes tasmaniensis	Spotted grass frog		Υ		
Litoria aurea *Endangered	Green and golden bell frog		Υ		
Litoria caerulea	Green tree frog		Υ		
Litoria citropa	Blue mountains tree frog		Υ	Υ	
Litoria ewingii	Brown tree frog		Υ		
Litoria fallax	Eastern dwarf tree frog		Υ		
Litoria lesueuri	Lesueur's frog		Υ	Υ	
Litoria peronii	Peron's tree frog		Y	Υ	
Litoria phyllochroa	Leaf-green tree frog		Υ	Υ	
Litoria verreauxii	Verreaux's frog		Υ	Υ	
Mixophyes balbus *Endangered	Stuttering frog		Υ		
Aves					
Acanthiza chrysorrhoa	Yellow-rumped thornbill		Υ	Υ	
Acanthiza lineata	Striated thornbill	Y	Y	Υ	Υ
Acanthiza pusilla	Brown thornbill	Υ	Υ	Υ	Υ
Acanthiza reguloides	Buff-rumped thornbill		Y	Υ	Υ
Acanthorhynchus tenuirostris	Eastern spinebill	Υ	Υ	Υ	Y
Accipiter cirrocephalus	Collared sparrowhawk		Υ	Y	
Accipiter fasciatus	Brown goshawk		Υ		

^{*} Listing NSW Threatened Species Conservation Act 1995

[#] Listing Commonwealth Environment Protection and Biodiversity Conservation Act 1999

Australian owletnightar Alisterus scapularis Australian king-parrot Anas castanea Chestnut teal Anthochaera carunculata Red wattlebird Anthochaera phrygia *Critically endurgend of Circlically endurgend of Circlical endurgend of C	Class/species	Common name	Bermagui	Mumbulla	Murrah	Tanja
Anas castanea Chestnut teal Y Anthochaera caruncular Red wattlebird Y Y Y Y Anthochaera phrygia "Critically endangered "Y Artamus cyanopterus Dusky woodswallow Y Artamus cyanopterus Pellow-teated Cockatoo Y Artamus cyanopterus Pellow-teated Cockatoo Y Artamus variolosus Brush cuckoo Y Artamus variolosus Avariolosus Y Artamus variolosus Pellow-tailed black-cockatoo Y Artamus variolosus Pellow-	Aegotheles cristatus			Υ	Υ	Y
Anthochaera carunculata Anthochaera carunculata Anthochaera phrygia "Critically endangered #Critically #Critically endangered #Critically #Critically endangered #Critically #Crit	Alisterus scapularis			Υ	Υ	Y
Anthochaera phrygia "Critically endangered #Critically endangered #C	Anas castanea	Chestnut teal		Υ		
Aquila audax Wedge-tailed eagle Y Y Y Y Ardea ibis^ Cattle egret Y Artamus cyanopterus Dusky woodswallow Y Y Y Y Y Y Y Y Y Y Y Y Y Y Y Y Y Y Y	Anthochaera carunculata	Red wattlebird		Υ	Υ	Υ
Ardea ibis^ Cattle egret Y Artamus cyanopterus Dusky woodswallow Y Artamus cyanopterus Dusky woodswallow Y Cacatua galerita Sulphur-crested cockatoo Cacomantis flabelliformis Fan-tailed cuckoo Y Y Y Cacomantis variolosus Brush cuckoo Y Y Y Y Calligavis chrysops Yellow-faced Y Noneyeater Callocephalon fimbriatum Sang-gang cockatoo Y Y Y Y Callyptorhynchus funereus Yellow-tailed black-cockatoo Callyptorhynchus funereus Cockatoo Callyptorhynchus lathami Horsfield's bronze-cuckoo Chalcites basalis Horsfield's bronze-cuckoo Chalcites lucidus Shining bronze-cuckoo Chenonetta jubata Australian wood duck Chroicocephalus novaehollandiae Cinclosoma punctatum Spotted quail-thrush Y Y Climacteris erythrops Red-browed treecreeper (eastern subspecies) Colluricincla harmonica Grey shrike-thrush Y Y Y Y Y Y Y Y Y Y Y Y Y		Regent honeyeater		Υ		
Artamus cyanopterus Dusky woodswallow Y Y Cacatua galerita Sulphur-crested cockatoo Pan-tailed cuckoo Fan-tailed cuckoo Y Y Y Y Cacomantis flabelliformis Fan-tailed cuckoo Y Y Y Y Caligavis chrysops Yellow-faced honeyeater Callocephalon fimbriatum Gang-gang cockatoo Y Y Y Y Calyptorhynchus funereus Yellow-tailed black-cockatoo Calyptorhynchus lathami Cockatoo Chalcites basalis Horsfield's bronze-cuckoo Chalcites lucidus Shining bronze-cuckoo Chenonetta jubata Australian wood duck Chroicocephalus novaehollandiae Cinclosoma punctatum Spotted quail-thrush Y Climacteris picumnus Victoriae Vulnerable (eastern subspecies) Colluricincla harmonica Grey shrike-thrush Y Y Y Y Y Y Y Y Y Y Y Y Y	Aquila audax	Wedge-tailed eagle		Υ	Υ	Υ
Cacatua galerita Sulphur-crested cockatoo Cacomantis flabelliformis Fan-tailed cuckoo Y Y Y Caligavis chrysops Pellow-faced honeyeater Callocephalon fimbriatum Gang-gang cockatoo Y Y Y Y Callyptorhynchus funereus Yellow-tailed black-cockatoo Calyptorhynchus lathami Clossy black-cockatoo Chalcites basalis Horsfield's bronze-cuckoo Chalcites lucidus Shining bronze-cuckoo Chenonetta jubata Australian wood duck Chroicocephalus novaehollandiae Cinclosoma punctatum Spotted quail-thrush Y Y Climacteris picumnus Victoriae Vulnerable Prown treecreeper Colluricincla harmonica Grey shrike-thrush Y Y Y Y Y Y Y Y Y Y Y Y Y	Ardea ibis^	Cattle egret		Υ		
Cacomantis flabelliformis Fan-tailed cuckoo Y Y Y Y Y Cacomantis variolosus Brush cuckoo Y Y Y Y Caligavis chrysops Yellow-faced honeyeater Y Callocephalon fimbriatum Gang-gang cockatoo Y Y Callyptorhynchus funereus Yellow-tailed black-cockatoo Y Callyptorhynchus lathami Glossy black-cockatoo Y Chalcites basalis Horsfield's bronze-cuckoo Chalcites lucidus Shining bronze-cuckoo Chenonetta jubata Australian wood duck Chroicocephalus novaehollandiae Silver gull Y Climacteris picumnus Y Climacteris picumnus Grey shrike-thrush Y Coracina papuensis White-bellied cuckoo-shrike		Dusky woodswallow		Υ	Υ	
Caligavis chrysops Yellow-faced honeyeater Callocephalon fimbriatum Gang-gang cockatoo Y Y Y Y Callyptorhynchus funereus Yellow-tailed black-cockatoo Calyptorhynchus lathami 'Vulnerable Calses basalis Chalcites basalis Chalcites basalis Chalcites lucidus Chalcites lucidus Chenonetta jubata Australian wood duck Chroicocephalus novaehollandiae Cinclosoma punctatum Spotted quail-thrush Y Y Y Y Y Climacteris picumnus Vellow-tailed black-cockatoo Y Y Y Y Y Y Y Y Y Y Y Y Y Y Y Y Y Y	Cacatua galerita	-		Υ		
Caligavis chrysops Yellow-faced honeyeater Callocephalon fimbriatum Gang-gang cockatoo Y Y Y Y Callyptorhynchus funereus Yellow-tailed black-cockatoo Calyptorhynchus lathami Glossy black-cockatoo Chalcites basalis Horsfield's bronze-cuckoo Chalcites lucidus Shining bronze-cuckoo Chenonetta jubata Australian wood duck Cinclosoma punctatum Spotted quail-thrush Y Climacteris erythrops Red-browed treecreeper Climacteris picumnus victoriae "Vulnerable" Coracina novaehollandiae Black-faced cuckoo-shrike Willow-tailed Y Y Y Y Y Y Y Y Y Y Y Y Y Y Y Y Y Y Y	Cacomantis flabelliformis	Fan-tailed cuckoo	Υ	Υ	Υ	Υ
Callocephalon fimbriatum Callyptorhynchus funereus Callyptorhynchus lathami Callyptorhynchus lathami Cockatoo Callyptorhynchus lathami Cockatoo Chalcites basalis Chalcites basalis Chalcites lucidus Chalcites lucidus Chalcites lucidus Chalcites lucidus Chenonetta jubata Chenonetta jubata Cinclocephalus novaehollandiae Cinclosoma punctatum Climacteris erythrops Red-browed treecreeper Climacteris picumnus victoriae Vulnerable Coracina papuensis White-bellied cuckoo Chalcites lucidus Callyptorhynchus lathami Clossy black- cockatoo Chalcites basalis Cockatoo Chalcites basalis Cockatoo Chalcites basalis Cockatoo Chalcites basalis Cockatoo Chalcites lucidus Chorsicela basalis Cockatoo Chalcites basalis Cockatoo Chalcites basalis Cockatoo Chalcites basalis Cockatoo Chalcites lucidus Chorsicela basalis Cockatoo Chalcites lucidus Cockatoo Chalcites basalis Cockatoo Chalcites basalis Cockatoo Chalcites basalis Cockatoo Cockatoo Chalcites basalis Cockatoo Cockatoo Chalcites basalis Cockatoo Cockatoo Chalcites basalis	Cacomantis variolosus	Brush cuckoo		Υ		Y
Calyptorhynchus funereus Calyptorhynchus funereus Calyptorhynchus lathami Cockatoo Calyptorhynchus lathami Glossy black- cockatoo Chalcites basalis Horsfield's bronze- cuckoo Chalcites lucidus Shining bronze- cuckoo Chenonetta jubata Australian wood duck Chroicocephalus novaehollandiae Silver gull Y Climacteris erythrops Red-browed treecreeper Climacteris picumnus victoriae Vulnerable Coracina novaehollandiae Black-faced cuckoo- shrike Coracina papuensis White-bellied cuckoo-shrike	Caligavis chrysops		Υ	Υ	Υ	Y
Calyptorhynchus lathami Calysy black-cockatoo Chalcites basalis Horsfield's bronze-cuckoo Chalcites lucidus Shining bronze-cuckoo Chenonetta jubata Australian wood duck Chroicocephalus novaehollandiae Silver gull Climacteris erythrops Red-browed treecreeper (eastern subspecies) Colluricincla harmonica Black-faced cuckoo-shrike Coracina papuensis Classy black-cockatoo Y Y Y Y Y Y Y Y Y Y Y Y Y Y Y Y Y Y		Gang-gang cockatoo		Y	Y	Y
Chalcites basalis Chalcites basalis Horsfield's bronze-cuckoo Chalcites lucidus Shining bronze-cuckoo Chenonetta jubata Australian wood duck Chroicocephalus novaehollandiae Silver gull Cinclosoma punctatum Spotted quail-thrush Y Climacteris erythrops Red-browed treecreeper Climacteris picumnus victoriae "Vulnerable" (eastern subspecies) Coracina novaehollandiae Black-faced cuckoo-shrike White-bellied cuckoo-shrike	Calyptorhynchus funereus			Y		
Chalcites lucidus Shining bronze-cuckoo Chenonetta jubata Australian wood duck Chroicocephalus oduck Silver gull Y Clinclosoma punctatum Spotted quail-thrush Y Y Climacteris erythrops Red-browed treecreeper Climacteris picumnus victoriae "Vulnerable" Coracina novaehollandiae Black-faced cuckooshrike White-bellied cuckoo-shrike				Υ	Υ	
Chenonetta jubata Australian wood duck Chroicocephalus novaehollandiae Cinclosoma punctatum Spotted quail-thrush Y Y Climacteris erythrops Red-browed treecreeper Climacteris picumnus victoriae "Vulnerable" (eastern subspecies) Colluricincla harmonica Black-faced cuckooshrike White-bellied cuckoo-shrike	Chalcites basalis			Υ		
Chroicocephalus novaehollandiae Cinclosoma punctatum Spotted quail-thrush Climacteris erythrops Red-browed treecreeper Climacteris picumnus victoriae "Vulnerable" Colluricincla harmonica Grey shrike-thrush Coracina novaehollandiae Black-faced cuckooshrike White-bellied cuckooshrike	Chalcites lucidus			Υ	Υ	Υ
Cinclosoma punctatum Spotted quail-thrush Y Y Climacteris erythrops Red-browed treecreeper Climacteris picumnus victoriae *Vulnerable (eastern subspecies) Colluricincla harmonica Grey shrike-thrush Y Y Y Coracina novaehollandiae Black-faced cuckooshrike White-bellied cuckoo-shrike	Chenonetta jubata			Y		
Climacteris erythrops Red-browed treecreeper Climacteris picumnus brown treecreeper (eastern subspecies) Colluricincla harmonica Grey shrike-thrush Y Y Y Coracina novaehollandiae Black-faced cuckooshrike White-bellied cuckoo-shrike	Chroicocephalus novaehollandiae	Silver gull		Υ		
treecreeper Climacteris picumnus victoriae *Vulnerable* Colluricincla harmonica Grey shrike-thrush Y Y Y Coracina novaehollandiae Black-faced cuckoo-shrike White-bellied cuckoo-shrike	Cinclosoma punctatum	Spotted quail-thrush			Υ	Υ
victoriae *Vulnerable (eastern subspecies) Colluricincla harmonica Grey shrike-thrush Y Y Y Coracina novaehollandiae Black-faced cuckoo-shrike Y Y Y Coracina papuensis White-bellied cuckoo-shrike Y Y	Climacteris erythrops			Υ	Υ	
Coracina novaehollandiae Black-faced cuckoo-shrike Y Y Y Coracina papuensis White-bellied Y Y cuckoo-shrike	Climacteris picumnus victoriae *Vulnerable			Υ		
Shrike Coracina papuensis White-bellied Y Y Cuckoo-shrike	Colluricincla harmonica	Grey shrike-thrush		Υ	Υ	Y
cuckoo-shrike	Coracina novaehollandiae			Υ	Υ	Υ
Coracina tenuirostris Cicadabird Y Y	Coracina papuensis				Y	Y
	Coracina tenuirostris	Cicadabird		Υ	Υ	

Class/species	Common name	Bermagui	Mumbulla	Murrah	Tanja
Cormobates leucophaea	White-throated treecreeper	Υ	Υ	Υ	Y
Corvus coronoides	Australian raven		Υ	Υ	Υ
Cracticus torquatus	Grey butcherbird		Υ	Υ	
Dacelo novaeguineae	Laughing kookaburra		Υ	Υ	Υ
Daphoenositta chrysoptera *Vulnerable	Varied sittella		Υ	Υ	Υ
Dicaeum hirundinaceum	Mistletoebird		Υ	Υ	Υ
Eopsaltria australis	Eastern yellow robin	Υ	Υ	Υ	Υ
Eurostopodus mystacalis	White-throated nightjar		Υ	Υ	Υ
Falco peregrinus	Peregrine falcon		Υ		
Falcunculus frontatus frontatus	Eastern shrike-tit		Υ	Υ	
Gallinago hardwickii^	Latham's snipe		Υ		
Gerygone mouki	Brown gerygone	Υ	Υ	Υ	
Glossopsitta pusilla *Vulnerable	Little lorikeet		Υ		
Grallina cyanoleuca	Magpie-lark		Υ		
Haliaeetus leucogaster^	White-bellied sea- eagle		Υ		Υ
Haliastur sphenurus	Whistling kite		Υ	Υ	
Hieraaetus morphnoides *Vulnerable	Little eagle		Υ		
Hirundapus caudacutus^	White-throated needletail		Υ	Υ	
Hirundo neoxena	Welcome swallow		Υ	Υ	
Leucosarcia melanoleuca	Wonga pigeon	Υ	Υ	Υ	Υ
Lophoictinia isura *Vulnerable	Square-tailed kite		Υ		
Macropygia amboinensis	Brown cuckoo-dove		Υ	Υ	
Malurus cyaneus	Superb fairy-wren		Υ	Υ	Υ
Manorina melanophrys	Bell miner	Υ	Υ	Υ	
Meliphaga lewinii	Lewin's honeyeater	Υ	Υ	Υ	
Melithreptus brevirostris	Brown-headed honeyeater		Υ	Υ	Y
Melithreptus lunatus	White-naped honeyeater	Υ	Y	Y	Y
Menura novaehollandiae	Superb lyrebird	Υ	Υ	Υ	Y
Microcarbo melanoleucos	Little pied cormorant		Υ		
Microeca fascinans	Jacky winter		Υ	Υ	
Monarcha melanopsis	Black-faced monarch	Υ	Υ	Υ	Y
Myiagra cyanoleuca	Satin flycatcher		Υ		

Class/species	Common name	Bermagui	Mumbulla	Murrah	Tanja
Myiagra rubecula	Leaden flycatcher		Υ	Υ	Υ
Neochmia temporalis	Red-browed finch	Υ	Υ	Υ	Υ
Nesoptilotis leucotis	White-eared honeyeater		Υ	Υ	
Ninox novaeseelandiae	Southern boobook		Υ	Υ	Υ
Ninox strenua *Vulnerable	Powerful owl		Υ	Υ	Υ
Nycticorax caledonicus	Nankeen night heron		Υ		
Oriolus sagittatus	Olive-backed oriole		Υ	Υ	Υ
Pachycephala pectoralis	Golden whistler	Y	Υ	Υ	Υ
Pachycephala rufiventris	Rufous whistler		Υ	Υ	Υ
Pardalotus punctatus	Spotted pardalote		Υ	Υ	Υ
Pardalotus striatus	Striated pardalote		Υ	Υ	Υ
Petrochelidon ariel	Fairy martin		Υ	Υ	
Petrochelidon nigricans	Tree martin		Υ		
Petroica boodang *Vulnerable	Scarlet robin		Υ	Υ	Υ
Petroica phoenicea *Vulnerable	Flame robin		Υ		
Petroica rosea	Rose robin		Υ	Υ	Υ
Phaps elegans	Brush bronzewing		Υ		
Philemon corniculatus	Noisy friarbird			Υ	Υ
Phylidonyris novaehollandiae	New Holland honeyeater	Y	Y	Υ	
Phylidonyris pyrrhoptera	Crescent honeyeater	Υ	Υ	Υ	Υ
Platycercus elegans	Crimson rosella		Υ	Υ	Υ
Podargus strigoides	Tawny frogmouth		Υ	Υ	
Psophodes olivaceus	Eastern whipbird	Υ	Υ	Υ	
Ptilonorhynchus violaceus	Satin bowerbird	Υ	Υ	Υ	
Pycnoptilus floccosus	Pilotbird		Υ	Υ	
Rhipidura albiscapa	Grey fantail	Υ	Υ	Υ	Υ
Rhipidura rufifrons	Rufous fantail	Υ	Υ	Υ	
Sericornis frontalis	White-browed scrubwren	Y	Υ	Υ	Υ
Sericornis magnirostra	Large-billed scrubwren	Y	Υ		
Sericulus chrysocephalus	Regent bowerbird			Υ	
Smicrornis brevirostris	Weebill		Υ		
Strepera graculina	Pied currawong		Υ	Υ	Υ
Todiramphus sanctus	Sacred kingfisher		Υ	Υ	Υ
Trichoglossus haematodus	Rainbow lorikeet		Υ	Υ	

Class/species	Common name	Bermagui	Mumbulla	Murrah	Tanja
Tyto novaehollandiae *Vulnerable	Masked owl	Υ	Υ	Υ	
Tyto tenebricosa *Vulnerable	Sooty owl		Υ	Υ	Υ
Zoothera lunulata	Bassian thrush		Υ		
Zosterops lateralis	Silvereye		Υ	Υ	Υ
Mammalia					
Acrobates pygmaeus	Feathertail glider		Υ		
Antechinus agilis	Agile antechinus			Υ	
Antechinus stuartii	Brown antechinus			Υ	
Antechinus swainsonii	Dusky antechinus		Υ		
Austronomus australis	White-striped freetail-bat		Υ	Υ	Y
Cercartetus nanus *Vulnerable	Eastern pygmy- possum		Y		Y
Chalinolobus morio	Chocolate wattled bat		Υ	Υ	Υ
Falsistrellus tasmaniensis *Vulnerable	Eastern false pipistrelle		Υ		
Isoodon/Perameles sp.	Unidentified bandicoot		Υ	Υ	Υ
Kerivoula papuensis *Vulnerable	Golden-tipped bat		Υ		
Macropus giganteus	Eastern grey kangaroo		Υ	Υ	
Macropus rufogriseus	Red-necked wallaby			Υ	
Miniopterus australis *Vulnerable	Little bentwing-bat		Υ		
Miniopterus schreibersii oceanensis *Vulnerable	Eastern bentwing- bat		Y	Υ	
Nyctophilus geoffroyi	Lesser long-eared bat		Υ	Υ	
Nyctophilus gouldi	Gould's long-eared bat		Υ	Υ	
Ornithorhynchus anatinus	Platypus	Υ			Υ
Perameles nasuta	Long-nosed bandicoot		Y	Υ	Υ
Petauroides volans #Vulnerable	Greater glider		Υ	Υ	Υ
Petaurus australis *Vulnerable	Yellow-bellied glider	Υ	Υ	Υ	Υ
Petaurus breviceps	Sugar glider		Υ	Υ	Υ
Phascolarctos cinereus *Vulnerable #Vulnerable	Koala	Υ	Υ	Υ	Y

Class/species	Common name	Bermagui	Mumbulla	Murrah	Tanja
Potorous tridactylus *Vulnerable #Vulnerable	Long-nosed potoroo		Υ	Υ	
Pseudocheirus peregrinus	Common ringtail possum	Y Y		Υ	Y
Pteropus sp.	Flying-fox	Υ	Υ		Υ
Rattus fuscipes	Bush rat		Υ	Υ	
Rattus lutreolus	Swamp rat		Υ	Υ	
Rhinolophus megaphyllus	Eastern horseshoe- bat		Υ	Υ	
Scoteanax rueppellii *Vulnerable	Greater broad-nosed bat		Y		
Scotorepens orion	Eastern broad-nosed bat		Y		
Sminthopsis crassicaudata	Fat-tailed dunnart		Υ		
Sminthopsis leucopus *Vulnerable	White-footed dunnart			Υ	
Tachyglossus aculeatus	Short-beaked echidna	Y			Υ
Trichosurus sp.	Brushtail possum	Y	Υ		Υ
Trichosurus vulpecula	Common brushtail possum		Υ	Υ	Υ
Vespadelus darlingtoni	Large forest bat		Υ		
Vespadelus regulus	Southern forest bat		Υ		
Vespadelus vulturnus	Little forest bat		Υ	Υ	Υ
Vombatus ursinus	Common wombat		Υ	Υ	
Wallabia bicolor	Swamp wallaby		Υ	Υ	
Reptilia					
Acanthophis antarcticus	Common death adder		Y		Y
Acritoscincus platynota	Red-throated skink		Υ		
Amphibolurus muricatus	Jacky lizard		Υ		
Cryptophis nigrescens	Eastern small-eyed snake		Υ		
Drysdalia rhodogaster	Mustard-bellied snake		Y	Υ	
Egernia saxatilis	Black rock skink		Υ		
Egernia saxatilis intermedia			Υ		
Eulamprus heatwolei	Yellow-bellied water- skink		Y		
Eulamprus tenuis	Barred-sided skink		Υ		
Intellagama lesueurii howitti	Gippsland water dragon		Y		

Murrah Flora Reserves Draft Final Working Plan

Class/species	Common name	Bermagui	Mumbulla	Murrah	Tanja
Lampropholis delicata	Dark-flecked garden sunskink		Υ		
Lampropholis guichenoti	Pale-flecked garden sunskink		Υ		
Notechis scutatus	Tiger snake		Υ		
Saproscincus mustelinus	Weasel skink		Υ		
Tiliqua scincoides	Eastern blue-tongue		Υ		Υ
Varanus varius	Lace monitor		Υ		

Appendix 3: Named vehicle trails, bicycle and horse access, and maintenance of roads and trails

Roads and trails	Length (km)	Capacity / Class	Access category	Horse	Bicycle
Tanja Flora Reserve					
Goats Knob Road		Cat 7 Essential	Public	Yes	Yes
Quarry Road		Cat 7 Essential	Public	Yes	Yes
Reedy Swamp Road		Cat 1 Important	Public	Yes	Yes
Vimy Ridge Road		Cat 1 and 7 Imp.	Public	Yes	Yes
Mumbulla Flora Reserve					
Mumbulla Creek Road		Cat 1 Essential	Public	Yes	Yes
Gugunyal (Mumbulla Trig) Road		Cat 1 Essential	Public and Management	No	No
Clarks Road		Cat 1 Essential	Management	No	No
Doctor George Fire Trail		Cat 7 Important	Public	Yes	Yes
Warlands Road		Dormant	Not classified	Yes	Yes
Tea Ridge Road		Cat 1 Essential	Public	Yes	Yes
Lizard Road		Cat 1 Essential	Public	Yes	Yes
Smiths Road		Cat 1 Important	Public	Yes	Yes
Knights Creek Road		Cat 1 Essential	Public	Yes	Yes
Benny Gowings Road		Cat 1 Important	Public	Yes	Yes
Whittles Road		Cat 1 Important	Public	Yes	Yes
Nobby Trail		Dormant	Public	Yes	Yes
Bumble Trail		Cat 9 Important	Management	Yes	Yes
Conquestron Trail		Cat 9 Important	Management	Yes	Yes
Caldecots Link		Cat 9 Important	Management	Yes	Yes
Bunga Pinch Road		Cat 1 Important	Public	Yes	Yes
Bunga Pinch Fire Trail		Cat 7 Important	Public	Yes	Yes
Mountain Trail		Cat 7 Important	Public	Yes	Yes
Ridge Trail		Cat 1 Important	Public	Yes	Yes
Brockelos Trail		Cat 1 Important	Public	Yes	Yes
Williams Trail		Cat 9 Important	Management	Yes	Yes
Back River Road		Cat 1 Essential	Public	Yes	Yes
Wyuna Trail					
		Dormant	Closed	No	No
Darby Trail			Closed Management	No Yes	No Yes
Darby Trail Murrah Flora Reserve		Dormant			

Murrah Flora Reserves Draft Final Working Plan

Roads and trails	Length (km)	Capacity / Class	Access category	Horse	Bicycle
Horse Head Road		Cat 7 Important	Public	Yes	Yes
Honeymoon Ridge Road		Cat 7 Important	Public	Yes	Yes
Honeymoon Fire Trail		Cat 7 Essential	Public	Yes	Yes
Number One Trail		Cat 9 Important	Management	Yes	Yes
Number Two Trail		Dormant	Management	Yes	Yes
Number Three Trail		Cat 9 Important	Management	Yes	Yes
Number Four Trail		Dormant	Management	Yes	Yes
Number Five Trail		Dormant	Management	Yes	Yes
Number Six Trail		Dormant	Management	Yes	Yes
Number Seven Trail		Cat 7 Important	Management	Yes	Yes
Number Eight Trail		Dormant	Management	Yes	Yes
Correa Road		Dormant	Management	Yes	Yes
Chefs Hat Road		Cat 7 Important	Public	Yes	Yes
Cuttagee Creek Track		Cat 9 Important	Management	Yes	Yes
Clearwaters Road		Cat 7 Important	Public	Yes	Yes
Tradewinds Road		Cat 7 Important	Public	Yes	Yes
Tranquility Road		Cat 7 Important	Public	Yes	Yes
Four Winds Drive		Cat 9 Important	Public	Yes	Yes
Bermagui Flora Reserve					
Nutleys Creek Road		Cat 1 Essential	Public	Yes	Yes
Alexander Drive		Cat 1 Essential	Public	Yes	Yes
Black Marlin Drive		Cat 1 Essential	Public	Yes	Yes
River Road		Cat 1 Important	Public	Yes	Yes
Pigs Crossing Road		Cat 1 Important	Public	Yes	Yes
Freds Trail		Cat 9 Important	Management	Yes	Yes
Dusky Ridge or Barret's Trail		Cat 7 Important	Public	Yes	Yes
Mangans Creek Road		Cat 1 Important	Public	Yes	Yes
Home Farm Trail		Cat 9 Important	Public	Yes	Yes

For explanation of fire trail category and carrying capacity classifications see: Bush Fire Coordinating Committee Policy No. 1/2003 – Fire Trails

Appendix 4: Works program action list

1 Koala survey and monitoring Refine and deliver a scientifically designed and robust koala monitoring and research program building on past success. The monitoring of koala distribution and occupancy rates will continue with a minimum of 80 grid sites reassessed annually. Data analysis comparing the results derived from these surveys with those from previous surveys will be undertaken using the *!koa!a data management tool developed by the University of Canberra. All fresh pellet and tissue samples opportunistically collected will be provided to the Koala Health Hub (University of Sydney) to assist research into the genetics and disease status of the population. 2 Koala habitat rehabilitation Develop small-scale rehabilitation trials for areas dominated by thick *Allocasuarina* and other regrowth that would appear to be restricting koala feed species regeneration. Apply the most successful rehabilitation methods to larger areas and monitor the outcomes. 3 Fire management Deliver, monitor and evaluate the Murrah components of the landscape fire management strategy with an emphasis on fuel management approaches that do not potentially limit the koala population's recovery. Undertake planned hazard reduction and fire suppression operations as necessary, in consultation with the koala monitoring project manager and Biamanga National Park Board of Management. 4 Aboriginal involvement Engage with the Aboriginal community via the Biamanga National Park Board of Management and the Bega and Merrimans local Aboriginal land councils to enable their involvement in cultural land management practices including 'on Country' activities. Initiate and support the production of an oral history of Aboriginal involvement in the south-east forests timber industry and traditional Park and other Aboriginal land conservation management programs. Provide preferential tendering to Aboriginal organisations for delivery of culturally relevant projects. 5 Pest management Continue management of the reserves in accordance with legisl	Priority	. Proposed actions	No.
Develop small-scale rehabilitation trials for areas dominated by thick Allocasuarina and other regrowth that would appear to be restricting koala feed species regeneration. Apply the most successful rehabilitation methods to larger areas and monitor the outcomes. 3 Fire management Deliver, monitor and evaluate the Murrah components of the landscape fire management strategy with an emphasis on fuel management approaches that do not potentially limit the koala population's recovery. Undertake planned hazard reduction and fire suppression operations as necessary, in consultation with the koala monitoring project manager and Biamanga National Park Board of Management. 4 Aboriginal involvement Engage with the Aboriginal community via the Biamanga National Park Board of Management and the Bega and Merrimans local Aboriginal land councils to enable their involvement in cultural land management practices including 'on Country' activities. Initiate and support the production of an oral history of Aboriginal involvement in the south-east forests timber industry and traditional land management. Establish integration with adjoining Biamanga National Park and other Aboriginal land conservation management programs. Provide preferential tendering to Aboriginal organisations for delivery of culturally relevant projects. 5 Pest management Continue management of the reserves in accordance with legislative requirements, NPWS guidelines and the regional pest management plan, with an emphasis on the recurrent wild dog control program.	1	Koala survey and monitoring Refine and deliver a scientifically designed and robust koala monitoring and research program building on past success. The monitoring of koala distribution and occupancy rates will continue with a minimum of 80 grid sites reassessed annually. Data analysis comparing the results derived from these surveys with those from previous surveys will be undertaken using the <i>ikoala</i> data management tool developed by the University of Canberra. All fresh pellet and tissue samples opportunistically collected will be provided to the Koala Health Hub (University of Sydney) to assist research into the genetics	
Deliver, monitor and evaluate the Murrah components of the landscape fire management strategy with an emphasis on fuel management approaches that do not potentially limit the koala population's recovery. Undertake planned hazard reduction and fire suppression operations as necessary, in consultation with the koala monitoring project manager and Biamanga National Park Board of Management. 4 Aboriginal involvement Engage with the Aboriginal community via the Biamanga National Park Board of Management and the Bega and Merrimans local Aboriginal land councils to enable their involvement in cultural land management practices including 'on Country' activities. Initiate and support the production of an oral history of Aboriginal involvement in the south-east forests timber industry and traditional land management. Establish integration with adjoining Biamanga National Park and other Aboriginal land conservation management programs. Provide preferential tendering to Aboriginal organisations for delivery of culturally relevant projects. 5 Pest management Continue management of the reserves in accordance with legislative requirements, NPWS guidelines and the regional pest management plan, with an emphasis on the recurrent wild dog control program.	1	Develop small-scale rehabilitation trials for areas dominated by thick Allocasuarina and other regrowth that would appear to be restricting koala feed species regeneration. Apply the most successful rehabilitation methods to larger areas and monitor the	2
Engage with the Aboriginal community via the Biamanga National Park Board of Management and the Bega and Merrimans local Aboriginal land councils to enable their involvement in cultural land management practices including 'on Country' activities. Initiate and support the production of an oral history of Aboriginal involvement in the south-east forests timber industry and traditional land management. Establish integration with adjoining Biamanga National Park and other Aboriginal land conservation management programs. Provide preferential tendering to Aboriginal organisations for delivery of culturally relevant projects. 5 Pest management Continue management of the reserves in accordance with legislative requirements, NPWS guidelines and the regional pest management plan, with an emphasis on the recurrent wild dog control program. 6 Community involvement	1	Deliver, monitor and evaluate the Murrah components of the landscape fire management strategy with an emphasis on fuel management approaches that do not potentially limit the koala population's recovery. Undertake planned hazard reduction and fire suppression operations as necessary, in consultation with the koala monitoring project manager and	3
Continue management of the reserves in accordance with legislative requirements, NPWS guidelines and the regional pest management plan, with an emphasis on the recurrent wild dog control program. 6 Community involvement	1	Engage with the Aboriginal community via the Biamanga National Park Board of Management and the Bega and Merrimans local Aboriginal land councils to enable their involvement in cultural land management practices including 'on Country' activities. Initiate and support the production of an oral history of Aboriginal involvement in the south-east forests timber industry and traditional land management. Establish integration with adjoining Biamanga National Park and other Aboriginal land conservation management programs. Provide preferential tendering to Aboriginal organisations for delivery of culturally	4
6 Community involvement	1	Continue management of the reserves in accordance with legislative requirements, NPWS guidelines and the regional pest management plan, with an	5
Flora Reserves and investigate further opportunities for volunteer work, particularly for koala survey and monitoring programs.	2	Community involvement Invite community engagement and feedback on the management of the Murrah Flora Reserves and investigate further opportunities for volunteer work,	6

No.	Proposed actions	Priority
7	Roads Complete the assessment of roads to determine those roads essential for management or needed for public and neighbour access, and the standard to which they should be maintained. Assess road closures for potential non-motorised recreational use. Maintain the roads, trails and associated infrastructure to the agreed standards. Ensure quarry sources meet legislative and policy requirements.	2
8	Encroachment issues Produce an inventory of encroachment issues, their status, their priority and approach, required management action and timetable to resolution.	2
9	Monitoring and reporting, plan review and adaption Produce an MER sub plan to provide a single source for monitoring, reporting and adaption of the working plan's actions. Concisely summarise and aggregate annually the outcomes from the actions. Implement a five-year review cycle with intermediate updates allowed when new and significant information arises. All such reviews will include a synthesis of outcomes and reporting from this plan and stakeholder consultation.	2
10	Assets and infrastructure Develop an infrastructure register for the reserves and append it to this working plan at the next review. Investigate and seek external funding for the development of suitable minor recreational nodes in high-use areas, such as at river locations.	2
11	Ecological knowledge Opportunistically undertake native animal and plant and vegetation community surveys and assessments of the reserves, prioritising threatened entities. Update the species list in this working plan at the next review cycle.	3
12	Documentation of FCNSW and BVSC user agreements Produce an inventory of user agreements, their status and renewal / replacement requirements.	3