

Sustainability Assessment


Gap Bluff

Renovation and Refurbishment of Existing Buildings

Submitted to Office of Environment and Heritage

REVISED EXHIBITION DRAFT

September 2017 | 14270



1.0	Introduction	3
2.0	Project Description	4
2.1	Location	4
2.2	Proposed Activity	6
3.0	Built Structures and Facilities	
	Assessment	8
3.1	Scale and Mass	8
3.2	Design and Appearance	14
3.3	Resource Use, Energy, Materials and Waste	22
3.4	Optimising Existing Building or Place	
	Performance	27
3.5	Sustainability during Construction and	
	Operation	29
3.6	Sustainable Park Management Partnerships	31
4.0	Special Activities and Uses Assessmen	nt33
4.1	Planning for Sustainability Prior to the	
	Activity or Use	33
4.2	Access and Transport	36
4.3	Waste Management	38
4.4	Energy and Water Use	40
4.5	Consumable Products	41
4.6	Promotion and Education	42
4.7	Monitoring Performance	43

Figures

Figure 1 - Site context (general location of site		
highlighted in red)	4	
Figure 2 - Location of buildings - South Head, Camp Cove		
and Green Point Precinct	5	
Figure 3 - Location of buildings - Gap Bluff Precinct	5	
Figure 4 – Revised Armoury massing	9	
Figure 5 - Before (above) and after (below)		
photomontages of proposed Armoury		
(building location highlighted in red)	10	
Figure 6 – The proposed Armoury at night (building		
highlighted in red)	10	
Figure 7 – Existing Armoury building	13	
Figure 8 – Proposed Armoury building	13	
Figure 9 - Passive design strategy - Officers Mess		
Figure 10 – Passive design strategy – Armoury		
Figure 11 - Passive design strategy - 33 Cliff Street		

Figure 12 - Passive design strategy - Green Point
Cottage 19
Figure 13 - Passive design strategy - Gap Bluff Cottage 20
Figure 14 - Passive design strategy - Constables Cottage 20

DISCLAIMER

This report was prepared by Gap Bluff Hospitality in good faith exercising all due care and attention, but no representation or warranty, express or implied, is made as to the relevance, accuracy, completeness or fitness for purpose of this document in respect of any particular user's circumstances. Users of this document should satisfy themselves concerning its application to, and where necessary seek expert advice in respect of, their situation. The views expressed within are not necessarily the views of the Office of Environment and Heritage (OEH) and may not represent OEH policy.

© Copyright State of NSW and the Office of Environment and Heritage

1.0 Introduction

The purpose of this part of the assessment process is to consider the sustainability issues associated with proposals involving built facilities and structures, including modifications to existing places. Information provided will inform decision-making on whether to grant a lease or licence under section 151 of the National Parks and Wildlife Act 1974 (NPW Act), including whether the requirements of s.151B(1) and the sustainability assessment criteria adopted by the Director General of the Office of Environment & Heritage (OEH) under s.151B(3) have been met.

The approach below is consistent with the intent of the NSW Government Sustainability Policy and OEH's Sustainability Action Plan. These commit the Government and OEH to leading by example in sustainable water and energy use, reducing greenhouse gas emissions and waste, and increasing sustainable procurement. It also builds on the key and supporting design principles from the OEH Park Facilities Manual.

This part of the assessment process also demonstrates how the project will contribute to the achievement of park management objectives, including those related to conservation and public use and enjoyment. This recognises the desire for projects that go beyond just the provision of tourism and visitor facilities, and looks to establish active partnerships that provide both conservation and public enjoyment returns.

2.0 Project Description

2.1 Location

The site is located within the suburb of Watsons Bay, within the Sydney Harbour National Park.

The location of the site, in relation to the Sydney CBD, is shown in **Figure 1** below. The locations of the six buildings relevant to this assessment are shown in **Figures 2** and **3**.

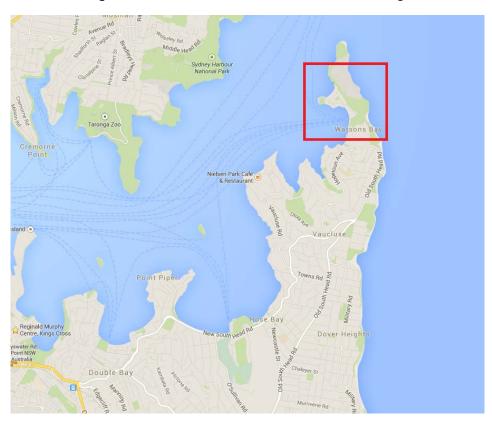


Figure 1 - Site context (general location of site highlighted in red)

Source: Google maps

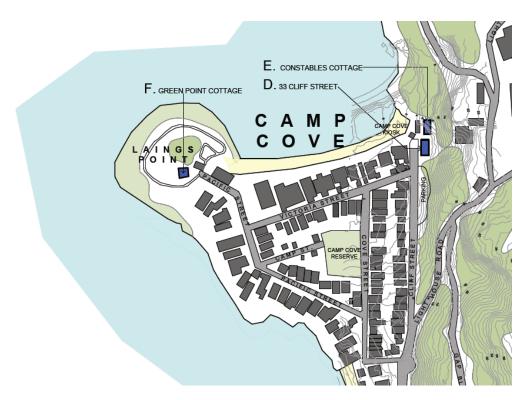


Figure 2 – Location of buildings – South Head, Camp Cove and Green Point Precinct Source: RF Architects



Figure 3 – Location of buildings – Gap Bluff Precinct

Source: RF Architects

Refer to the accompanying Review of Environmental Factors for detailed information on the existing environment.

2.2 Proposed Activity

The revised activity is briefly summarised as follows.

Gap Bluff Precinct

· Officers Mess

- Although this building is currently vacant, its most recent use was as a function/reception centre. This use is proposed to be continued.
- Adaptive reuse, internal and roof alterations including acoustic treatments and external landscaping.
- Including reception areas, kitchen, office and store, bridal rooms, amenities and a lift for accessible compliance.
- Capacity for 95 for banquet-type functions, or 110 for cocktail functions.

Armoury

- Although this building is currently vacant, its most recent use was as a function/reception centre. This use is proposed to be continued.
- Adaptive reuse, internal renovations including acoustic treatments, addition of a small side wing and external landscaping.
- Including reception area, enclosed terrace, kitchen, storage, amenities, bridal room and a chair lift for accessible compliance.
- Capacity for 140 persons for banquet-type functions, or 160 for cocktail functions.

Gap Cottage

- Although this building is currently vacant, its most recent use was as staff accommodation.
 This use is proposed to be changed to short-term holiday accommodation.
- Adaptive reuse, minor internal renovations and external landscaping.

South Head, Camp Cove and Green Point Precinct

Constables Cottage

- Although this building is currently vacant, its most recent use was as short-term holiday accommodation. This use is proposed to be continued.
- Adaptive reuse, minor internal renovations and external landscaping.

33 Cliff Street

- Although this building is currently vacant, its most recent use was as staff accommodation.
 This use is proposed to be changed to short-term holiday accommodation.
- Adaptive reuse, minor renovations and reconfiguration, including excavation for a new garage, and external landscaping.

• Green Point Cottage

 Although this building is currently vacant, its most recent use was as short-term accommodation. This use is proposed to be continued.

- Adaptive reuse, minor internal renovations and reconfiguration, and external landscaping.

Key changes to the proposal since the original exhibition in 2015 include:

- Deletion of the proposed second floor level of the Armoury;
- Changing the use of Constables Cottage from a café/restaurant to short-stay accommodation;
- Provision of sufficient on-site parking to accommodate all guest and staff parking requirements;
- Incorporation of additional acoustic and noise containment measures;
- Enabling complimentary community use of Officers Mess or Armoury on up to 10 occasions per year;
- Hosting a Community Open Day to Constables Cottage, 33 Cliff Street, Green Point Cottage and Gap Bluff Cottage; and
- Introduction of a daily cap on patron numbers, with a maximum of 410 guests attending functions at the Gap Bluff Precinct on any one day.

Refer to the accompanying Review of Environmental Factors for a more detailed explanation of the proposed activity.

3.0 Built Structures and Facilities Assessment

3.1 Scale and Mass

3.1.1 Height and Siting

Guiding principle

Manage building height and locations to avoid prominence.

Considerations or Benchmarks

New facilities or alterations to existing structures should generally aim to be limited to a single storey unless there is a detailed justification based on consideration of the existing park setting, any identified future desired character for the park, site constraints and design opportunities.

Avoid:

- Locating facilities on ridgelines or hill-tops and in drainage flow-paths.
- Significant overshadowing of adjoining publicly accessible areas or vegetation.
- Reducing existing public access to natural features such as foreshores, beaches, waterways and headlands, recreational facilities and places of social or cultural significance.

Assessment

The proposed activity involves the adaptive reuse of, and renovations to, existing buildings — no new buildings or significant additions to existing buildings are proposed. As such, the buildings are sited as they currently exist within the park setting. Their location is not proposed to be changed. Further, public access to both precincts is proposed to be maintained, and access to the existing buildings will be improved as a result of the proposal, given that the buildings currently have limited accessibility to the public.

Whilst the Armoury was originally proposed as a two storey building, the scale of the building has been reduced to respond to submissions raised during the public exhibition period. Under the revised proposal, the Armoury, Gap Bluff Cottage, 33 Cliff Street, Constables Cottage and Green Point Cottage will all remain as single storey buildings. The Officers Mess will remain a two storey building, as currently exists; this is not proposed to be changed due to the heritage significance of the building.

A photomontage showing the revised proposal for the Armoury is provided at **Figure 4** below.



Figure 4 - Revised Armoury massing

Source: RF Architects

Before and after photomontages of the Armoury, as seen from the Harbour, are shown below at **Figure 5**. A view of the Armoury at night is provided at **Figure 6**. The images demonstrate that the visual impacts associated with the revised proposal are minimal. The renovated Armoury building sits within the maximum height of existing building. The deletion of the second storey means that visual impacts during the day are generally consistent with existing views of the building. Further, recessive colours and natural materials have been selected to ensure that the building sits comfortably in the existing landscaped setting. The existing vegetation will continue to be the dominant feature when the site is viewed from the Harbour.





Figure 5 – Before (above) and after (below) photomontages of proposed Armoury (building location highlighted in red)

Source: RF Architects

Whilst the proposal would be visible at night time from the Harbour, most views would be very distant, and the amount of light emitted will not be stronger or more expansive than any of the other light sources visible in the area.




Figure 6 – The proposed Armoury at night (building highlighted in red)

Source: RF Architects

The revised proposal would result in improved overshadowing impacts compared to the original scheme. The revised Armoury is within the maximum height of the existing building, and so any impacts would be generally consistent with existing overshadowing. The overshadowing impacts are minimised through the use of a low-profile skillion roof. Further, the areas that would be

overshadowed comprise a lawn area and roads — no high-value public spaces or areas of vegetation would be overshadowed.

3.1.2 Separation and Setbacks

Guiding principle

Design and layout facilities to achieve integration and promote the park experience.

Considerations or Benchmarks

- Provide sufficient separation between facilities to support visual and acoustic privacy, control
 overshadowing and allow provision for landscaping and other measures to assist blending into
 the surroundings.
- Use setbacks to define the development edge, create good quality and well-managed entrances, and support integration with the landscape.
- Provide clear on-ground delineation of the boundary of the area occupied by the facility (for example, using landscaping, signage or low-key fencing).
- Locate facilities to encourage engagement and experience of natural sights and sounds.

Assessment

As noted previously, the revised activity involves renovation and refurbishment of existing buildings. The location of the buildings is not proposed to be changed; therefore building separation and setbacks will remain as currently exists. Any impacts caused by the proximity of the buildings to each other or to surrounding development would therefore need to be managed through design solutions or landscaping included in the proposed works.

A detailed acoustic assessment of the Armoury and the Officers Mess has been undertaken as part of the Review of Environmental Factors, and is detailed more fully within the Acoustic Report prepared by Marshall Day Acoustics, included at **Appendix C**. The report details a number of design elements that have been implemented to manage noise egress from the proposed buildings, including the revised proposal for a fully enclosed, more solid balcony to the Armoury. The Report also details the management measures that will be implemented during the operation of the sites. With the incorporation of these design and management measures, the proposed activity's acoustic impacts can be appropriately managed. The deletion of the second storey to the Armoury and the change of use of Constables Cottage will lessen any acoustic impacts associated with the proposal.

It is also noted that noise levels due to the operation of the short stay accommodation at Constables Cottage and 33 Cliff Street are unlikely to vary greatly from a typical residential use. Whilst the use of the new terrace at 33 Cliff Street may lead to some additional noise, any offensive noise would be governed by the sanctions and penalties in the Holiday and Short Term Rental Code of Conduct. The proposed adaptation works, including the terrace, would not extend beyond the existing building envelope and would not have a visual or heritage impact on the neighbouring Constables Cottage.

In terms of the Gap Bluff Precinct, delineation of the boundary will not be necessary as full public access to the area is proposed to be maintained. Buildings will be secured as necessary outside operating hours. In this way, the proposal will encourage public appreciation of the natural sights and sounds of the precinct.

In terms of the South Head, Camp Cove and Green Point Precinct, public access may be restricted in line with the existing situation. Constables Cottage, 33 Cliff Street and Green Point Cottage will be used as temporary visitor accommodation, and will effectively be private property. The boundaries of these properties are defined by existing fencing.

In relation to lighting, the Armoury and Officers Mess are proposed to be lit at night. However, lights will face downwards, not outwards, and will be as focused as possible to ensure that light spill is kept to a minimum. External lighting at night would not result in any significant adverse impacts on surrounding residences. Additional details around lighting will be provided within the Construction Assessment Procedure should the REF receive approval to proceed to that stage.

Regarding signage, the existing gate sign to the Gap Bluff Precinct will be retained as existing. Some wayfinding and historical information signage is also proposed within the precinct, and the existing brass building identification sign on the Officers Mess will be restored and reinstated. Further, statutory parking signage is proposed to identify entry and exit points, disabled parking spaces and to direct people to park in marked bays only.

3.1.3 Density and Footprint

Guiding principle

Use the minimal area necessary to support the planned use.

Considerations or Benchmarks

- Ensure that the overall number of facilities does not dominate the park setting or exceed the
 capacity of the area such that there are adverse impacts on environmental quality or the
 enjoyment of other park users.
- Use the minimum area that is absolutely necessary and avoid expansion of the footprint to
 include extraneous and unnecessary design elements, such as landscaped areas and water
 features, unless these are essential to the effective management and operation of the facility.
- Favour building designs that require minimal ground or soil disturbance, such as lightweight, modular, prefabricated or raised off-ground options.
- For multiple buildings or structures (including camping areas) consider the relative merits of dispersed or concentrated layouts.
- Aim to locate supporting infrastructure (such as toilets and parking) in accessible and contained nodes avoiding unnecessary duplication.

Assessment

Officers Mess

No extensions are proposed to be added to the Officers Mess building. Works are generally confined to the existing building footprint. Some minor landscaping works are proposed in the gardens surrounding the building.

Armoury

A comparison between the existing and proposed ground floor plans is shown below.

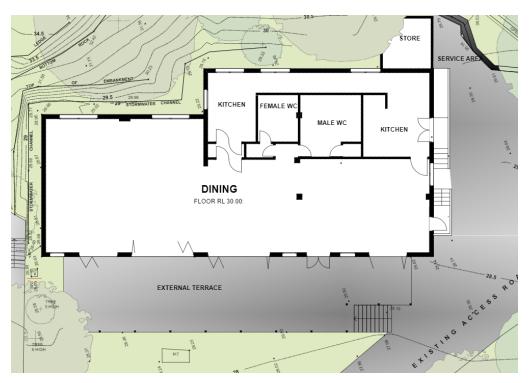


Figure 7 – Existing Armoury building

Source: RF Architects

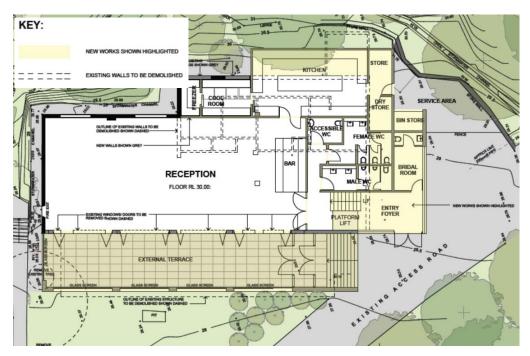


Figure 8 - Proposed Armoury building

Source: RF Architects

As shown, the building is proposed to be extended to the rear (north-east) and to the side (south-west). Some minor excavation will be undertaken to accommodate the kitchen, cool room store and building footings. The revised proposal does not require any excavation of the adjoining rockface.

As such, the activity footprint would be larger than that of the existing building, but will generally be extended across areas that have previously been cleared. Some minor landscaping works are proposed in the gardens surrounding the building.

Gap Bluff Cottage

As only minor works are proposed, the activity footprint will generally be confined to the existing building footprint, notwithstanding minor landscaping works around the building.

Constables Cottage

Under the revised proposal, the activity footprint for Constables Cottage will generally be confined to the existing building footprint. External works are limited to minor landscaping works around the building.

As only minor works are proposed, the activity footprint will generally be confined to the existing building footprint, notwithstanding minor landscaping works.

33 Cliff Street

As only minor works are proposed, the activity footprint will generally be confined to the existing building footprint, notwithstanding minor landscaping works around the building. A new terrace area is proposed on the north-western side of the building. However, this terrace area will be built over the location of the existing car port, with the car port itself being lowered to create a garage below. The footprint of the works will therefore be the same or very similar to that of the existing building, and will not result in any significant increase in the bulk or scale of the building.

Green Point Cottage

As only minor works are proposed, the activity footprint will generally be confined to the existing building footprint, notwithstanding minor landscaping works around the building. A new terrace area is proposed on the south-western side of the building. Although this terrace would marginally increase the footprint of the existing building, the location and orientation of the terrace, as well as the small scale of the addition, would not result in any significant impacts or any significant increase to the bulk and scale of the building.

3.2 Design and Appearance

3.2.1 Form and Style

Guiding principle

- Design facilities to fit with and respond to the landscape.
- Build facilities that suit the local environment.

Considerations or Benchmarks

Facilities should:

- Be simple, robust and recognisable.
- Seek to blend with the park setting and landscape, rather than reflect design trends.
- Be contemporary and reflective of the times.
- Clearly of an Australian vernacular.

Facilities should not:

- Dominate the park setting.
- Seek to imitate historic or international building design styles.

Materials and colours should:

- Be appropriate to the location, function, climatic condition and intended use.
- Be guided by environmental constraints, for example snow loads, insect attack, bushfire hazard, corrosion in marine environments.
- Visually integrate with the setting, with a preference for locally sourced. materials and colour palettes.
- Be vandal resistant and easy to clean.
- Be genuine and not disguised as alternative materials (unless this assists in blending in or results in demonstrated sustainability benefits).

Assessment

The buildings have been designed to retain heritage fabric where possible. Where new additions have been incorporated, the intent is for the design to:

- Be respectful and appropriate to the location and the parkland setting.
- Be contemporary and elegant, without being imitative or false in its intentions.
- Incorporate high quality materiality and a subdued and complementary colour palette.

Further explanation of how this has been achieved in the design of each individual building is detailed below.

The Armoury

The Armoury, currently used as a function centre, has been extensively altered, leaving little of the original building fabric and reducing the building's significance.

The proposed upgrades to the Armoury are to reinvigorate its current adapted reuse as a function centre to premium standards for a destination facility. This is achieved through more significant upgrades to the existing building.

Whilst recognising the original building has been significantly modified over the years; the proposed design approach to the upgrades is to reinforce and reinstate the simple, robust character and scale of the original Armoury building. Subsequent additions such as the lightweight pergola structure are replaced with horizontal masonry and concrete elements on the ground floor to provide a solid base.

The proposal has been revised to delete the planned additional storey to the Armoury building. This will result in the Armoury building being generally consistent with its current form, and within the maximum height of the existing building. This will eliminate the potential for any adverse visual impacts from the Harbour and surrounding areas. Further, recessive colours and natural materials have been selected to ensure that the building sits comfortably in the existing landscaped setting. The existing vegetation will continue to be the dominant feature when the site is viewed from the Harbour.

Constables Cottage

The revised proposal seeks to retain and conserve the existing cottage layout and fabric, and will result in fewer alterations to the fabric of the building, with the proposed works limited to upgrades of spaces which have little heritage significance. This includes the construction of a new ensuite within a later addition at the northern end of the cottage. The proposal will make the building publicly accessible and will ensure the retention and conservation of this historically significant building.

Gap Bluff Cottage

The proposal for Gap Bluff Cottage is to maintain the current cottage aesthetic with refurbishment of the existing external fabric and details.

Internally, the cottage will be converted to a single bedroom accommodation with an open living area. Materials and details will complement the cottage aesthetic, utilising timber flooring and trim details.

Green Point Cottage

The proposal for Green Point Cottage is to maintain the cottage aesthetic with refurbishment of the existing external fabric and elements, many of which are original to this simple federation style cottage. Refurbishment of the enclosed verandah will include replacement of the external windows and cladding.

Internally, the cottage's living areas will be expanded to open up to the verandah and external spaces to the south-west. Materials and details will complement the cottage aesthetic in order to maintain its original character and style, utilising materials such as timber flooring and trim details.

Officers Mess

The proposal for the Officers Mess is to reinstate the original roof line and adapt the 1990 extension to accommodate a commercial kitchen and reception area.

Internally, the original details will be partially retained and refurbished with key areas such as the first floor reception room refurbished to remove the introduced internal walls.

33 Cliff Street

The proposed upgrade will re-configure the planning, allowing for greater connection from the living areas to a new terrace area overlooking Camp Cove. The aesthetic will convey a modern clean interior with use of timber and glass throughout the living and terrace areas in order to enhance the connection with a premier vista.

3.2.2 Orientation, Solar Access and Ventilation

Guiding principle

Maximise use of natural light and air.

Considerations or Benchmarks

- Development should be oriented to optimise a northern aspect, daylight access to habitable rooms, use of prevailing breezes and natural ventilation.
- Building occupants should be able to adjust the quantity of daylight to suit their needs.
- Shading and glare control features, especially for summer use (high performance glass, eaves, awnings, louvres, plantings) should be incorporated.

Assessment

Given the proposal is for renovation and refurbishment to existing buildings, the existing orientation of the buildings have been retained. However, where possible, buildings have been designed to take advantage of prevailing breezes for natural ventilation. The intention is to naturally ventilate as many spaces as possible for the majority of the year. Where spaces are required to be enclosed for acoustic reasons, a manually controlled air conditioning system will be used.

Shading to windows will be used to encourage sun penetration in the winter and to shade spaces in the summer. Further, the Armoury and Officers Mess are thermally massive – as a result, internal temperatures will be stabilised. Passive design strategies will be used to minimise the amount of heat lost in the winter, and to maximise heat gain in the winter.

Figures 9 to **14** indicate the proposed passive design strategy for each building. Further detail as to solar access and cross ventilation strategies for each building are contained within the ESD Report at **Appendix J**.

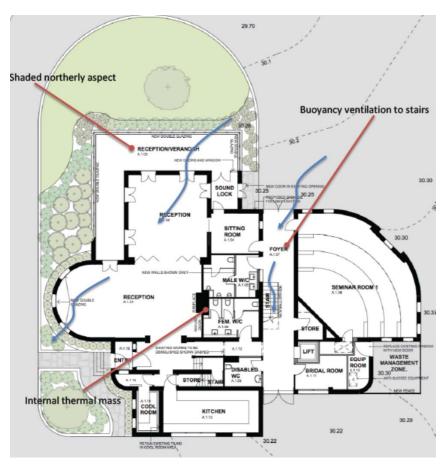


Figure 9 – Passive design strategy – Officers Mess

Source: Flux Consultants

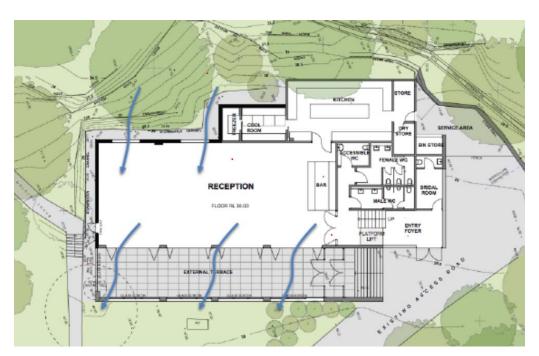


Figure 10 – Passive design strategy – Armoury

Source: Flux Consultants

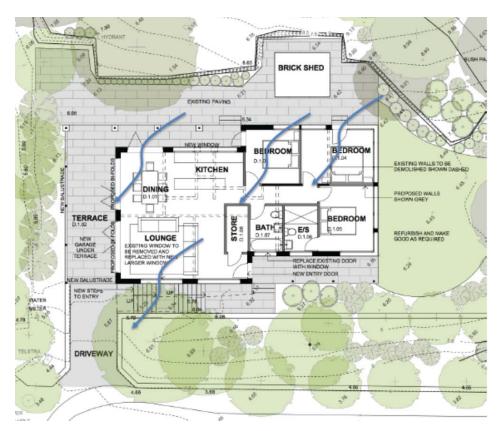


Figure 11 – Passive design strategy – 33 Cliff Street

Source: Flux Consultants



Figure 12 – Passive design strategy – Green Point Cottage

Source: Flux Consultants

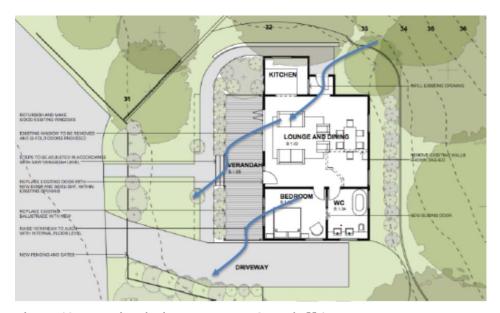


Figure 13 – Passive design strategy – Gap Bluff Cottage

Source: Flux Consultants

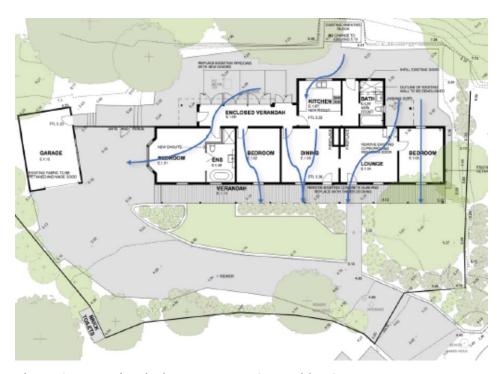


Figure 14 – Passive design strategy – Constables Cottage

Source: Flux Consultants

3.2.3 Amenity

Guiding Principle

Maintain or improve local amenity.

Considerations or Benchmarks

- Facilities should not have an adverse impact on significant viewpoints.
- Vegetation should not be removed for the sole purpose of improving views, unless there is clear heritage benefit.
- Facilities should not produce on-going noise, dust, odour or similar impacts that adversely affect the tranquillity of the park setting or surrounding areas.

Assessment

The changes to the proposed development will ensure that there are no impacts on existing views of the site.

As discussed at Section 3.1.1, the revised proposal for Constables Cottage now only involves minor internal renovations and refurbishments and so will not result in any visual impacts from the beach. Similarly, the reduced scheme for the Armoury will ensure that there are no adverse impacts on views from the Harbour. The building has been designed to sit within the maximum height of the existing structure, with the materials and form being recessive and subservient to the surrounding landscape. The building will barely be visible from Sydney Harbour.

A detailed acoustic assessment of the Armoury, and the Officers Mess has been undertaken as part of the Review of Environmental Factors, and is detailed more fully within the Acoustic Report prepared by Marshall Day Acoustics, included at **Appendix C**. The report details a number of design elements that have been implemented to manage noise egress from the proposed buildings, including the revised proposal for a fully enclosed, more solid balcony to the Armoury. The Acoustic Report also outlines the management measures that will be implemented during the operation of the sites. With the incorporation of these design and management measures, the proposed activity's acoustic impacts can be appropriately managed.

Any potential noise or dust impacts caused by construction will be addressed via the preparation of a detailed Construction Management Plan prior to the commencement of works. This plan will outline such details as construction hours, truck movements, use of equipment and tools, waste management, and the like.

The proposal will also significantly benefit the public by conserving and improving access to historic buildings and the precincts, and by providing opportunities for education and enjoyment of the rich history of the site. Overall, it is considered that the revised proposal will result in a significant public benefit, without any significant adverse impacts on amenity.

3.3 Resource Use, Energy, Materials and Waste

3.3.1 Materials Choice and Embodied Energy

Guiding Principle

Use the lowest energy materials that are suitable for the type of facility and its location.

Considerations or Benchmarks

- Justify materials selection for facilities taking into account embodied energy, useful life expectancy, available alternatives and lifecycle analysis; materials with high embodied energy, should only be used once all other feasible options have been exhausted.
- Aim to source local materials and labour.
- Reuse or adapt existing structures and elements wherever feasible.
- Where possible use recycled materials (including materials with recycled content) or materials that can be reused or recycled at the end of the life of the facility.
- Use flexible designs that allow for a modular approach, including use of pre-manufactured components with the ability to replace individual elements.
- New rainforest timber must not be used; hardwood should be sourced from regrowth or
 plantation forests, and all new timber should be certified by the Forest Stewardship Council or
 the Australian Forestry Standard.

Assessment

Due to the fact that the existing buildings are being adaptively reused, the proposed activity will not result in significant environmental impacts. Further, new materials will be prioritised to create healthy rooms and event spaces through the selection of low VOC sealants, adhesives and paints and low/zero formaldehyde composite wood products.

Low environmental impact products, including reused or FSC-certified timber and high recycled content materials will also be prioritised. Floor finishes and furnishings will be selected from GECA-certified (or similar) product lists where available.

Further detail is contained within the ESD Report at **Appendix J**.

3.3.2 Energy

Guiding Principle

- Use best practice and cost-effective measures to avoid and then minimise energy use.
- Use existing energy rating systems and tools, where practicable.

Considerations or Benchmarks

Incorporate design features into new buildings, or retrofitting or adaptation of existing buildings that will first avoid and then minimise energy use.

This should include, but not be limited to, consideration of:

- Building orientation.
- Insulation and heat ventilation.
- Window glazing, thermal-backed window coverings or draught-proofing to reduce summer heat gain and winter heat loss.
- Shading devices for windows, such as reversible screens or awnings, window hoods, verandahs, pergolas or landscape plantings.
- Lowering water heater temperatures or installing more efficient water heating systems, such as solar hot water, instantaneous gas, or heat pumps.
- Locally generated solar, wind, geothermal or other renewable energy sources;
- Energy efficient lighting and appliances, with a minimum 4-star rating under the Minimum Energy Performance Standards Scheme, including use of timers and sensors.
- Sourcing energy from accredited Green Power providers.
- Separate metering to enable monitoring of energy use.

Where a new or existing building is capable of being rated, use rating schemes to assist in evaluating the proposal. Proposals should aim to demonstrate that they exceed applicable ratings benchmarks and/or are consistent with stated best practice ratings.

Rating schemes include:

- BASIX;
- Nationwide House Energy Rating Scheme (NatHers); and
- Green Star.

Rating schemes may not be available or applicable to all building types. Achieving the rating benchmark or standard is only a desirable goal if it can occur without adverse impacts to the physical attributes of a site (for example, soils, hydrology or vegetation extent) or natural and cultural heritage values.

Assessment

It is noted that BASIX only applies to Development Applications and Complying Development Certificates when the works only involve alterations and additions. BASIX does not apply to development under Part 5.

BASIX affected development means any of the following development that is not BASIX excluded development: (our emphasis)

- (a) development that involves the erection (but not the relocation) of a BASIX affected building,
- (b) development that involves a change of building use by which a building becomes a BASIX affected building,

- (c) development that involves the alteration, enlargement or extension of a BASIX affected building, where the estimated construction cost of the development is:
 - (i) \$100,000 or more—in the case of development for which a development application or an application for a complying development certificate is made on or after 1 October 2006 and before 1 July 2007, or
 - (ii) \$50,000 or more—in the case of development for which a development application or an application for a complying development certificate is made on or after 1 July 2007,
- (d) development for the purpose of a swimming pool or spa, or combination of swimming pools and spas, that services or service only one dwelling and that has a capacity, or combined capacity, of 40,000 litres or more.

Due to the nature of the proposed use of the buildings, energy usage is expected to be significant, due to:

- permanently-installed equipment;
- · heating, cooling and ventilation systems; and
- lighting.

The project aims to minimise demand for energy, select efficient equipment where possible, and then ensure strategies are in place to minimise energy use in unoccupied spaces.

Strategies involve:

- selecting star-rated equipment where possible, within 0.5 stars of the best available;
- selecting high-efficiency HVAC equipment;
- implementing occupancy controls within rooms and other temporarily occupied back of house spaces;
- use of LED lighting in lieu of halogen lights; and
- establishment of energy optimisation and targets during the design finalisation phase of the project to enable ongoing effective management of the facility.

3.3.3 Water Use

Guiding Principle

- Use best practice and cost-effective measures to avoid and then minimise water use.
- Use existing water rating systems and tools, where practicable.

Considerations or Benchmarks

Incorporate design features into new buildings, or retrofitting or adaptation of existing buildings that will first avoid and then minimise water use.

This should include, but not be limited to, consideration of:

- Composting, dual or low-flush toilets.
- Rainwater capture, such as 'plumbed-in' rainwater tanks.
- On-site treatment and recycling.
- Improved garden management, such as low maintenance plantings, mulching, and strategic watering plans.
- Swales and bio-retention basins.
- Tap timers and drip irrigation.
- Use of high efficiency fittings (taps and showerheads) and appliances, with a minimum 4-star rating under the Water Efficiency Labelling and Standards Scheme or Smart Approved WaterMark products (for outdoor use).
- Separate metering to enable monitoring of water use.

Where a new or existing building is capable of being rated, use rating schemes to assist in evaluating the proposal. Proposals should aim to demonstrate that they exceed applicable ratings benchmarks and/or are consistent with stated best practice ratings.

Potential rating schemes include:

- BASIX; and
- Green Star.

Rating schemes may not be available or applicable to all building types. Achieving the rating benchmark or standard is only a desirable goal if it can occur without adverse impacts to the physical attributes of a site (for example, on soils, hydrology or vegetation extent), or natural and cultural heritage values.

Assessment

In terms of water use, the main users of water are expected to be bathrooms and kitchens.

Strategies for minimising water usage include:

- Selection of low flow WELS-rated fittings and fixtures.
- Selection of WELS-rated appliances and equipment where available.
- Use of best-practice commercial kitchen equipment.
- Low-water demand plants and landscape design.
- Incorporation of WSUD design to help deliver the water requirements of the landscape and treat stormwater emissions.

Further detail is contained within the ESD Report at **Appendix J**.

3.3.4 Miscellaneous Materials

Guiding Principle

Use materials with minimal environmental risk.

Considerations or Benchmarks

Avoid the use of the following materials, or products containing such materials, unless there is no feasible or available alternative:

- PVC.
- Volatile organic compounds.
- Copper chrome arsenate.
- Herbicides and pesticides.

Assessment

As noted previously, new materials will be prioritised to create healthy rooms and event spaces through the selection of low VOC sealants, adhesives and paints and low/zero formaldehyde composite wood products. Materials containing PVC, volatile organic compounds, copper chrome arsenate and herbicides and pesticides will also be avoided where possible.

3.3.5 Waste Management and Recycling

Guiding Principle

Avoid generating waste as the first priority, then reuse or recycle unavoidable waste.

Considerations or Benchmarks

Prioritise the minimisation of waste, supported by systems to collect, store, reuse and recycle unavoidable waste.

Provide details of planned waste management systems, including food and sewage wastes.

Innovative collection and treatment technologies may be considered, but preference must be given to systems that have been proven to be fit for the intended purpose and with least risk to the environment.

Assessment

As part of the Review of Environmental Factors, a Waste Management Plan has been prepared by Gap Bluff Hospitality, and is included at **Appendix K**. It is noted that the Officers Mess and the Armoury will be the primary waste producers. Due to the reduced scale of the activity, all waste will now be managed at its specific location, with most waste created and held at Officers Mess and the Armoury within appropriate containers within designated areas. Waste storage and collection will take place from each location. All waste from the short-term accommodation cottages will be removed as part of the cleaning procedures and stored at each location in typical Council bins, consistent with the domestic nature of the use.

Waste will be split into recyclable, non-recyclable, organics and special waste streams. The lessee will also be required to achieve an 80% minimum recycling target. Gap Bluff Hospitality will undertake ongoing education programs for staff, which will:

- explain the programs;
- provide education on what can go into each bin; and
- provide positive reinforcement of the recycling program's success through reporting volumes, reductions in emissions, number of trees saved, and so on.

Further information is provided within the Waste Management Plan at **Appendix K** or the ESD Report at **Appendix J**.

3.4 Optimising Existing Building or Place Performance

3.4.1 Thermal Mass

Guiding Principle

Use and improve building mass to manage building temperature.

Considerations or Benchmarks

- Ensure the structural stability and on-going performance of masonry and stone buildings, including the relationship between heavy mass inner and outer walls and internal building temperatures.
- Identify opportunities to install insulating materials that will supplement or improve thermal performance (but also consider moisture implications see below).
- Locate uses within the planned adaptation to take best advantage of existing thermal mass, minimising the need for artificial heating and cooling.

Assessment

Due to the fact that existing buildings are being retained, there is little opportunity to further increase the thermal mass of the buildings. However, it is noted that the Armoury and Officers Mess are already thermally massive, which will significantly stabilise temperatures, making the spaces cooler during the day and warmer at night.

Passive design strategies will be implemented to maximise the benefit of this. Specifically, the design will focus on ensuring spaces do not lose heat during winter and become cold for extended periods of time. Systems used may include hydronic radiators or in slab heating.

Constables Cottage, Gap Bluff Cottage, 33 Cliff Street and Green Point Cottage are all lightweight structures that do not have the necessary thermal mass to effectively regulate heat gain and loss. However, these buildings do feature natural cross-ventilation, which will help to control heat gain. Further, window and door seals will be improved to ensure that heat loss is kept to a minimum during winter.

3.4.2 Controlling Moisture

Guiding Principle

Improve the functioning of the building envelope.

Considerations or Benchmarks

- Ensure the proper functioning of natural ventilation systems, allowing the building to 'breathe'.
- Where feasible, and necessary to reduce dampness and promote ventilation, identify opportunities for new approaches and systems.
- Avoid measures that may be counter-productive to the building envelope and fabric. Where new
 insulation is proposed, demonstrate that this will not prevent the necessary evaporation of
 moisture.

Assessment

As noted previously, the buildings will maximise cross-ventilation where possible, which will allow the building to 'breathe', thereby reducing dampness and encouraging the evaporation of moisture.

Generally, all of the buildings are currently capable of being cross-ventilated, as shown in **Figures 9** - **14** above. Notwithstanding this, all existing systems will be replaced with low emission, low consumption, high efficiency air conditioning systems which will enable internal temperatures to be controlled. A side-effect of air conditioning systems is that they remove moist air and introduce dry air, thereby encouraging evaporation of moisture.

No significant new insulation that would prevent the evaporation of moisture is proposed.

3.4.3 Passive Heating and Cooling

Guiding Principle

Improve passive thermal performance to minimise heating and cooling needs.

Considerations or Benchmarks

Identify opportunities to maintain or improve thermal comfort without the need for mechanical heating or cooling. Potential measures for improving passive thermal performance include:

- repairing damaged windows, doors and seals (to avoid air infiltration);
- unblocking boarded over window openings, ceiling vents and flues, and re-opening blocked doorways; and
- removing introduced glazing over openable windows.

Assessment

Where damage to windows, doors and seals is evident, these components of the building will either be replaced or repaired consistent with the architectural drawings and any heritage constraints.

Similarly, if blocked openings are found, these will be opened up where possible and desirable. If glazing over openable windows exists within any building, the glazing will be removed.

3.4.4 Existing Heating Systems

Guiding Principle

Improve and adapt existing systems where cost-effective.

Considerations or Benchmarks

Identify opportunities to reuse and improve the efficiency of existing (including historic) heating systems, including consideration of whether the projected performance of an overhauled existing system will outweigh the costs and impacts of installing a new system.

Assessment

Due to the age of the existing systems and the nature of the proposed activity, they are unable to be retained and reused. All existing systems will be replaced with low emission, low consumption, high efficiency heating systems.

3.5 Sustainability during Construction and Operation

3.5.1 During Construction

Guiding Principle

Facilities meet existing standards.

Considerations or Benchmarks

Provide details of systems to be used during construction to ensure development is in accordance with approved plans, the Building Code of Australia (BCA) and Australian Standards, occupational health and safety requirements and manufacturer's instructions (for example for sustainable technologies).

For projects involving building and infrastructure, works will be required to obtain certification to demonstrate compliance with the BCA and relevant Australian standards.

Use construction equipment that meets best-practice emission standards.

Assessment

A BCA Statement has been prepared as part of the Review of Environmental Factors, and is included at **Appendix G**. The statement confirms that the proposed activity is capable of compliance with the provisions of the BCA.

A Construction Management Plan has been prepared as part of the Review of Environmental Factors, and is included at **Appendix I**. The Principal Certifying Authority will ensure that development is in accordance with the approved plans, Building Code of Australia and Australian Standards. Systems will also be implemented to ensure that occupational health and safety requirements will be adhered to.

It is also expected that construction equipment will meet best-practice emission standards where possible.

A number of management plans will be prepared and implemented during construction, including:

- a detailed Construction Management Plan;
- a Stormwater and Sediment Control Plan;
- a Construction Noise and Vibration Management Plan; and
- an Earthworks Plan for excavation.

3.5.2 During Operation, On-Going Use and Deconstruction

Guiding Principle

- · Assess performance and support continual improvement.
- Use existing rating systems and tools, where practicable.

Considerations or Benchmarks

Provide details of systems to be used to monitor environmental performance, adapt to address any short-falls in expected performance, and improve performance over time.

Provide an overview of planned maintenance requirements during the life cycle of the facility.

For temporary structures outline how the deconstruction phase will occur, including planned reuse or recycling of materials.

Where a new or existing building is capable of being rated, use rating schemes to assist in evaluating the on-going environmental performance of the facility. Proposals should aim to demonstrate that they exceed applicable ratings benchmarks and/or are consistent with stated best practice ratings.

Potential ratings schemes for on-going performance include:

- Green Star; and
- National Australian Built Environment Rating Scheme (NABERS).

Rating schemes may not be available or applicable to all building types.

Achieving the rating benchmark or standard is only a desirable goal if there are no adverse impacts to the physical attributes of a site (for example, on soils, hydrology or vegetation extent), or natural and cultural heritage values.

Assessment

During the operation of the facilities, energy and water use and waste generation will be monitored and reviewed periodically to ensure that the buildings are performing optimally and in-line with best practice, although concessions may need to be made, given the fact that the buildings are existing and are of significant heritage value.

The maintenance requirements of the buildings have not been specifically documented as yet. Environmental monitoring standards will be agreed as part of lease negotiations.

Generally, maintenance will occur as needed to ensure that the buildings remain in good condition and are conserved in line with the relevant Conservation Management Plan and any other requirements. If necessary, an Ongoing Maintenance Plan will be prepared. This will outline the specific maintenance requirements of each building and the frequency at which the maintenance will be undertaken. All maintenance will be undertaken by Gap Bluff Hospitality.

3.6 Sustainable Park Management Partnerships

3.6.1 Contribution to Park Management Objectives

Guiding Principle

Facilities provide a unique experience for visitors, and support park management and sustainability outcomes.

Considerations or Benchmarks

Proposals should indicate how they will contribute to or undertake actions that support conservation and public use and enjoyment of the park, such as:

- conservation services such as weed and pest control, habitat restoration, Aboriginal site protection, building conservation, scientific survey and monitoring;
- visitor experiences such as educational opportunities, volunteering, wildlife watching tours;
- visitor management and services such as marketing, products, interpretation, cleaning and waste management, maintenance, parking;
- park infrastructure such as power, water, roads, trails and tracks; and
- opportunities for employment of Aboriginal people.

Identify opportunities and approaches to provide park visitors with improved understanding of:

- · low-impact nature-based tourism; and
- the particular sustainability features of the facility.

Assessment

The proposal provides the opportunity for ongoing public access to the Gap Bluff Precinct. It also provides increased opportunities for public access to the historic Armoury and Officers Mess buildings.

In terms of the Gap Bluff Precinct, access to this precinct will be maintained at all times for walking or other recreational activities. Access to the specific buildings within the precinct will be only during operating hours and will be limited to staff or function guests.

Access to Constables Cottage, 33 Cliff Street, Green Point Cottage and Gap Bluff Cottage will be made available to guests of these properties, with 33 Cliff Street and Gap Bluff Cottage being made publically accessible for the first time. Any member of the public will be able to book these properties as accommodation.

Specific sustainability strategies will include:

- A conservation partnership between Gap Bluff Hospitality and the National Parks and Wildlife Service, which will:
 - provide public benefits through greater access and enjoyment of the grounds and heritage buildings;
 - enable the conservation of heritage significant buildings that would otherwise continue to fall into disrepair;
 - facilitate upgrades to the public domain and landscape surrounding each building, and coordinated waste management and cleaning of each building and surrounding landscapes; and
 - ensure the viability of Gap Bluff, enabling the uses to prosper and become an increased asset to the National Parks and Wildlife Service and NSW Government.
- Provision of a room manual, which will help guests understand the sustainability features within
 each room and how to best use the feature to achieve good comfort and the smallest
 environmental footprint.
- Preparation of a sustainable operations manual, which will be used to train staff with respect to
 management and operations of the sustainability features and assist in performance monitoring
 and communication of the design intent. The manual will deal with waste, cleaning, monitoring,
 system control, as well as key features to communicate to staff and visitors.

4.0 Special Activities and Uses Assessment

4.1 Planning for Sustainability Prior to the Activity or Use

4.1.1 Defining the Proposal

Guiding Principle

Opportunities to incorporate sustainable practice are identified early.

Considerations or Benchmarks

Proposals should include identification of all parts of the activity or use, including:

- Stages (set-up, operation and pack-up).
- Any permanent or temporary construction.
- Size or footprint of area required.
- Ancillary works (such as any works required for access).
- Timing and hours of operation.
- Number of participants (patrons and staff).
- Cost of participation or ticket pricing (if applicable).

Assessment

The proposed works for each building will occur over the following time periods:

- Officers Mess: November 2017 August 2018.
- The Armoury: November 2017 August 2018.
- Gap Bluff Cottage: November 2017 March 2018.
- Constables Cottage: February 2018 May 2018.
- 33 Cliff Street: November 2017 March 2018.
- Green Point Cottage: November 2017 March 2018.

All construction works will be permanent, no temporary construction or uses are proposed.

Ancillary works would include limited signage, lighting and CCTV cameras for the Armoury and the Officers Mess. To facilitate construction, there will be a series of site establishment works including construction of hoardings, crane erection and dismantling and footpath works.

The hours of operation for each building would be as follows:

- Officers Mess: Monday to Sunday, between 8:30am and 12:00 midnight (last drinks served at 11:30pm and service staff to depart by 12:30am).
- Armoury: Monday to Sunday, between 8:30am and 12:00 midnight (last drinks served at 11:30pm and service staff to depart by 12:30am).

The number of participants would be as follows. The proposed capacities are within the numbers established under the previous use:

- Officers Mess: Capacity for 95 for banquet-type functions, or 110 for cocktail functions, 9 staff.
- The Armoury: Capacity for 140 persons for banquet-type functions, or 160 for cocktail functions, 10 staff.

Building footprints are identified below.

Officers Mess

No extensions are proposed to be added to the Officers Mess building. Works are generally confined to the existing building footprint. Some minor landscaping works are proposed in the gardens surrounding the building.

Armoury

A comparison between the existing and proposed ground floor plans is shown at **Figures 7** and **8** at Section 3.1.3.

As shown, the building is proposed to be extended to the rear (north-east) and to the side (south-west). Some minor excavation will be undertaken to accommodate the kitchen, cool room store and building footings. The revised proposal does not require any excavation of the adjoining rockface.

As such, the activity footprint would be larger than that of the existing building, but will generally be extended across areas that have previously been cleared. Some minor landscaping works are proposed in the gardens surrounding the building.

Gap Bluff Cottage

As only minor works are proposed, the activity footprint will generally be confined to the existing building footprint, notwithstanding minor landscaping works around the building.

Constables Cottage

As only minor works are proposed, the activity footprint will generally be confined to the existing building footprint, notwithstanding minor landscaping works around the building.

33 Cliff Street

As only minor works are proposed, the activity footprint will generally be confined to the existing building footprint, notwithstanding minor landscaping works around the building. A new terrace area is proposed on the north western side of the building. However, this terrace area will be built over the location of the existing car port, with the car port itself being lowered to create a garage below. The footprint of the works will therefore be the same or very similar to that of the existing building, and will not result in any significant increase in the bulk or scale of the building.

Green Point Cottage

As only minor works are proposed, the activity footprint will generally be confined to the existing building footprint, notwithstanding minor landscaping works around the building. A new terrace area is proposed on the south western side of the building. Although this terrace would marginally increase the footprint of the existing building, the location and orientation of the terrace, as well as

the small scale of the addition, would not result in any significant impacts or any significant increase to the bulk and scale of the building.

4.1.2 Activity Management

Guiding Principle

- Proposals are comprehensively planned and actively managed.
- Public safety and security is paramount.

Considerations or Benchmarks

Identify arrangements for production, management and decision-making, including:

- The experience and expertise of the producers and the key personnel or staff to be involved with the activity in running similar activities, particularly in environmentally sensitive locations.
- Arrangements for training staff regarding the constraints and sensitivities of the park.
- Opportunities to use local labour.
- Details of any sponsorship for the activity and any expectations or requirements (such as signage).
- Details of financial arrangements, including the viability of any backers.
- Insurance (including public liability and event cancellation).
- Marketing and media management.
- Ticketing arrangements.
- Contingencies in the event of cancellation, postponement or alteration.

Proposals should include details of:

- Risk assessment, including site hazards.
- Security, including details of the security provider.
- Emergency management, including first aid facilities.

Assessment

Gap Bluff Hospitality is owned by Christopher Drivas, Managing Director of Dockside Group. Mr Drivas and Dockside Group currently manage some of Sydney's prime harbour-based function centres, including the Dockside Pavilion in Darling Harbour, Campbell's Stores in The Rocks, and Orso Bayside at The Spit, Mosman.

Dockside Group has significant experience with managing function centres and restaurants, including experience with weddings, business events, special occasions and formals. Further, facilities operated by Dockside Group are located in some of the most environmentally and visually sensitive areas of the harbour, such as The Rocks, Middle Harbour and Darling Harbour. As an experienced and successful operator, Dockside Group:

- Holds the necessary insurances, including public liability insurance;
- Manages and coordinates ticketing arrangements with event organisers, as necessary, depending on the type and nature of the event;
- Has the necessary financial backing to ensure the ongoing viability of the operation;
- Has arrangements in place if events and functions are cancelled or postponed; and
- Has dedicated marketing staff to manage marketing and media enquiries.

Staff training will be comprehensive and thorough, and will include training in respecting the heritage significance of the buildings and the environmental significance of the surrounding area. All staff who will be serving alcohol will be required to undertake the necessary Responsible Service of Alcohol training. Opportunities to use local labour will be used where possible.

Details of risk assessment, security and emergency management are detailed within the Plan of Management, prepared by Gap Bluff Hospitality, and included at **Appendix H**. Security and emergency management procedures include, but are not limited to:

- Licensed uniformed Security Officers are to be provided at a ratio of 1:100 patrons.
- From 30 minutes prior to the commencement of a function, 1 licensed uniformed Security Officer must patrol the external area of the licensed premises.
- For 30 minutes after the last patron has exited the licensed premises, 2 licensed uniformed Security Officer must patrol the external area of the licensed premises.
- Undesirable patrons will not be permitted to enter or remain in the venue.
- Responding to all alarms and duress situations as required.
- Developing a Fire and Emergency Management Plan for the Gap Bluff Centre properties.

4.2 Access and Transport

4.2.1 Access and Transport Arrangements

Guiding Principle

- Maximise opportunities for access by non-car means.
- Minimise impacts on general public access.

Considerations or Benchmarks

Identify arrangements for access to and within the site, including:

- Promotion of public transport use as the first preference.
- Bicycle, pedestrian and disabled access.
- Vehicle use, including car-parking.
- Any planned use of traffic marshals or controllers.

Limit any reductions in existing public access to natural features such as foreshores, beaches, waterways and headlands, recreational facilities and places of social or cultural significance, to those actions that are essential to the safe and efficient running of the activity or use.

Assessment

A Traffic Impact Assessment Report has been prepared by Ason Group (refer to **Appendix B**). The report addresses the relevant parking, traffic and access implications of the proposed activity.

The revised proposal, and in particular the reduced capacity of the Armoury and change of use of Constables Cottage will ensure that all parking is capable of being accommodated on site. Notwithstanding this, the proposal will continue to encourage non-car transport and minimise impacts on existing traffic and parking arrangements by implementing the following measures:

- Maximising the car parking the site can currently accommodate without any unnecessary works,
- Providing a 'constrained' parking provision that discourages car driving and encourages the use
 of alternative transport modes. Event organisers will be recommended to offer their guest minibus services and promote the public transportation services of Ferry and Bus. Additionally, guest
 will be recommended to car pool, further promoting designated drivers and taxi services
 (including private driver services such as Uber). Large Groups will be recommended to utilise
 larger coach transport. Presently large coach transport enters and exits via the Military Road.
- Preparing a Parking Plan of Management prior to the commencement of works.
- Providing overflow kerbside parking (for approximately 30 cars) on the access road to the north
 of the hardstand area which leads towards the access road to the naval base. On occasions that
 it is used for overflow parking, it is recommended that the road is managed to be temporarily
 one-way southbound to optimise traffic flow.
- Access to the Gap Bluff precinct for coaches and buses will continue as currently occurs. In this
 regard, coaches enter via the southern primary access with Military Road, unload passengers in
 front of the Armoury and turn within the hardstand area adjacent to the Armoury building to
 exit via the main access.
- Under the revised proposal, all arrival trips (other than coaches / busses) will be via the Lighthouse Road access, with vehicles exiting the site via the Military Road access. This will avoid potential congestion on the main access road at Military Road.
- The future operator of the function centres will provide a service whereby they would arrange with a coach/bus operator to service a function or event, promoted verbally and via their website and collateral.
- Whilst the shuttle bus is no longer required for Constables Cottage, a shuttle bus service will be
 used to increase accessibility between the function centre, Watsons Bay ferry terminal, Military
 Road bus terminal and identified locations located approximately 2km from the centre along
 Military Road during peak periods.

4.3 Waste Management

4.3.1 Waste Management Arrangements

Guiding Principle

Avoid generating waste as the first priority, then reuse or recycle unavoidable waste.

Considerations or Benchmarks

Prioritise the minimisation of waste, supported by systems to collect, store, reuse and recycle unavoidable waste.

Identify waste management arrangements including:

- Collection, sorting, recycling, disposal and measures to prevent animal access to waste.
- Toilet facilities, with preference to water and chemical free options.

Innovative collection and treatment technologies may be considered, but preference must be given to systems that have been proven to be fit for the intended purpose and with least risk to the environment.

Assessment

The primary objective of the Gap Bluff Hospitality (GBH) Pty Ltd Waste Management Plan is to establish processes enabling waste to be collected in a manner that minimises noise, volume of traffic and cross contamination therefore maximising the potential for minimal impact on the neighbourhood and to promote recycling.

Due to the reduced scale of the revised proposal, all waste will now be managed at its specific location, with most waste created and held at Officers Mess and the Armoury within appropriate containers within designated areas. Waste storage and collection will take place from each location. All waste from the short-term accommodation cottages will be removed as part of the cleaning procedures and stored at each location in typical Council bins, consistent with the domestic nature of the use.

This management plan is a fluid document which will be adjusted as required to meet the changing requirements and regulations in the Waste Management Industry including:

- Changes in tipping costs.
- Changes in what is accepted at tips.
- Changes in recycling methods.
- Changes in the definition of waste.
- Usage patterns and behaviour.
- Environmental, Presentation, Pest control etc.

For the purposes of this plan all waste is split into 4 major waste streams:

- Recyclable any item that is recyclable commonly referred to in this document as "Dry" waste.
- Non-Recyclable cross contaminated or non-recyclable waste streams, commonly referred to in this document as "General" waste.
- Organic Waste Food waste/organic waste that can be recycled through the organics waste stream via the PulpMaster system commonly referred to "Organic" waste in this document.
- Special Waste waste that must be handled in a special manner that may result in recyclable waste, items that are partially recyclable, re-usable products or non-recyclables.

Within the waste management areas, the following waste management measures will be adopted for the proposed activity:

- General Waste 1 General Waste 660L Bins will be provided at each location for the use of the cleaners. Collection will be arranged on an as needed basis, anticipated to be twice a week in low season April to August and 4 times a week in high season September to March.
- Organic Waste Organic/food waste is to be separated from other waste streams and placed in the Organic waste bins provided (Purple 120 litre mobile bins). Organic Waste will be processed in the PulpMaster system and converted to compost. The resulting compost will be used within the precinct pending approval from National Parks or collected for landfill, if not, albeit in significantly less volume.
- Cardboard A cardboard compactor is located in the waste management area. All cardboard will be transported in mobile plastic bins (240 litres) to the waste management area. 1x50Kg bale is anticipated per week.
- Glass Recycling A Bottle Crusher will be located at Officers Mess and The Armoury within an enclosed space to contain noise. All crushed glass waste is to be stored in blue 75 litre bins. Crushing of glass will be conducted at after 9.00am and before 10.00pm at night. It is estimated that 2x75 litre bins per venue will be sufficient for the anticipated volume of glassware per week, year-round. This will ensure a minimum of collections as glass is one of the bulkiest waste products.
- Cooking Oil Recycling A cooking oil recycling system is located within the waste management area. Oil caddies supplied by the service provider will be used to transport cooking oil for storage within the oil recycling system, ready for collection on an as needed basis. An estimated 1,000 litres of cooking oil will be consumed and recycled per year for Officers Mess and the Armoury.

See Section 3.3.5 and the Waste Management Plan at **Appendix K** for further information on waste management measures.

4.4 Energy and Water Use

4.4.1 Minimising Energy and Water Use

Guiding Principle

Use best practice and cost effective measures to avoid and then minimise energy and water use.

Considerations or Benchmarks

Provide details of energy and water supply and use, including measures that will first avoid and then minimise energy and water use.

This should include, but not be limited to, consideration of:

- Planning the event timing to maximise use of natural daylight.
- Use of energy and water efficient appliances, fittings and timers.
- Waterless toilets.
- Purchase or provision of bulk potable water (for example in designated drinking water tanks) to minimise the need for bottled water.
- Use of temporary renewable energy systems to support load requirements.
- Where generators are required, using models that run on biodiesel or meet best practice emission standards.
- · Sourcing accredited green power.
- Purchase of carbon credits to offset unavoidable energy use and achieve carbon neutrality or better.
- Energy and water monitoring systems.

Assessment

Energy reduction strategies will include:

- Selecting star-rated equipment where possible within 0.5 stars of best available
- · Selecting high-efficiency HVAC equipment
- Implementing occupancy controls within rooms and other temporarily occupied back of house areas
- · Use of LED lighting and external spaces and in lieu of halogen lights within rooms
- Energy optimisation and targets will be established

Water use strategies will include:

- Use of low flow WELS-rated fittings and fixtures.
- WELS-rated appliances and equipment where available.
- Use of best practice commercial kitchen equipment.

Ethos Urban | 14270 40

- Low water demand plants and landscape design.
- WSUD design to help deliver water requirements for landscaping and treatment of stormwater emissions.

See Section 3.3 and the ESD Report at Appendix J for further information on energy usage.

4.5 Consumable Products

4.5.1 Catering and Merchandise

Guiding Principle

Provide products that support the purpose of the activity, while minimising waste.

Considerations or Benchmarks

Provide details of any plans to provide food, beverages or merchandise, including:

- Whether alcohol will be sold and, if so, any licensing requirements and arrangements for responsible service.
- Opportunities to source local produce and local labour.
- Provision of tap or other potable water free of charge.
- Provision of cutlery, plates, cups and food packaging that is reusable or recyclable.
- Avoiding waste generation by minimising product packaging.
- Catering to a range of price levels and food styles (vegetarian, vegan, gluten free).
- Any souvenirs or other merchandise.

Activities must avoid:

- Promotional products, such as gifts, delegate packs and leaflets unless they are considered essential to the event and only then if they incorporate recycled or reusable materials.
- The sale of non-essential associated products, such as showbags, toys and imported souvenirs.

Assessment

The Armoury and Officers Mess will be licensed premises and will serve alcohol in accordance with Responsible Service of Alcohol requirements.

Local produce and labour will be used where possible. Tap water will be provided free of charge upon request.

Cutlery, plates and cups will be reusable. Reusable food packaging will be used where possible.

A range of food styles, including vegetarian, vegan and gluten-free requirements, will be catered to as part of any function.

4.5.2 Communications and Participants

Guiding principle

Avoid unnecessary paper usage.

Considerations or benchmarks

Maximise the use of paper-free and electronic communications for participants, such as on-line invitations, registrations, conference papers and presentations.

Assessment

Paper usage will be minimised where possible in the Gap Bluff Hospitality offices, and paper-free and electronic communications will be prioritised in the promotion of any function or event.

4.6 Promotion and Education

4.6.1 Promotion, Interpretation and Education

Guiding Principle

Activities and uses provide a unique experience for visitors, and support park management outcomes.

Considerations or Benchmarks

Detail how the activity will promote community awareness and understanding of the park and its conservation values, including:

- Opportunities for patrons to experience park values, such as guided tours, presentations, interpretation materials or cultural events.
- Use of event promotional material to emphasise park values, measures to protect those values during the event, and opportunities to experience the park.
- Opportunities for aboriginal employment.

Assessment

Although guided tours and the like are not proposed, the proposal provides the opportunity for ongoing public access to the Gap Bluff Precinct. It also provides increased opportunities for public access to the historic Armoury and Officers Mess buildings.

In terms of the Gap Bluff Precinct, access to this precinct will be maintained at all times for walking or other recreational activities. Access to the specific buildings within the precinct will be only during operating hours and will be limited to staff or function guests.

Further, in response to comments raised during the public exhibition period, Gap Bluff Hospitality proposes to:

• Implement a program which enables complimentary community use of Officers Mess or Armoury on up to 10 occasions per year; and

• Hold an annual Community Open Day to Constables Cottage, 33 Cliff Street, Green Point Cottage and Gap Bluff Cottage.

4.7 Monitoring Performance

4.7.1 Monitoring Performance

Guiding Principle

- Facilities meet existing standards.
- Assess performance and support continual improvement.

Considerations or Benchmarks

Provide details of systems for monitoring the environmental performance during set-up, operation and pack-up stages. This should include identification of maximum limits and monitoring benchmarks in key areas such as:

- The number of persons on site (including patrons and staff).
- Hours of operation.
- Water and energy use.
- Waste management.
- Noise.
- Vehicle traffic and parking.
- Patron satisfaction.

Assessment

The following monitoring measures will be implemented during operation of the facilities:

- Hours of operation will be managed in accordance with the Operational Plan of Management, and it will be the responsibility of on-site management to ensure these are adhered to. Operating hours will be reviewed and considered with any complaints from local residents.
- Staff and patron numbers will be managed in accordance with the Operational Plan of
 Management, and it will be the responsibility of on-site management to ensure these are
 adhered to. Patron capacity will be monitored, and will be considered if noise and or traffic and
 parking impacts are experienced. Staff levels will be monitored, and reviewed if staff levels are
 considered inappropriate to meet operational requirements.
- Energy and water use and waste generation will be monitored and reviewed periodically to
 ensure that the buildings are performing optimally and in-line with best practice, although
 concessions may need to be made, given the fact that the buildings are existing and are of
 significant heritage value. Whilst the maintenance requirements of the buildings have not been
 specifically documented as yet, environmental monitoring standards will be agreed as part of
 lease negotiations.
- Ongoing monitoring of noise egress and collection of any complaints from local residents will be undertaken. If necessary, additional acoustic mitigation measures will be incorporated.

- Waste management procedures will be continually monitored and optimised to reduce the amount of waste generated, and to minimise the impact of waste collection on the surrounding areas.
- The amount of vehicle traffic generation and parking usage will be monitored. If necessary, additional mitigation measures will be implemented, as detailed in the Traffic Impact Assessment.
- Patron satisfaction is a prime consideration for Gap Bluff Hospitality, and will be carefully
 monitored. If necessary, measures will be adopted to optimise patron satisfaction where
 required.