

# State of the catchments 2010

# Marine waters and ecosystems

# **Southern Rivers region**

# **State Plan target**

By 2015 there is no decline in the condition of marine waters and ecosystems.

# Background

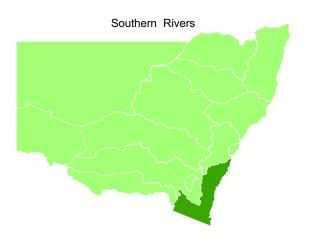
The Southern Rivers region accounts for 40 per cent of the state's coastline, a distance of 730 km. The region covers 2972 km<sup>2</sup> of ocean, of which 33.3 per cent is within marine protected areas, comprising:

- 6% marine park sanctuary zone
- 16% marine park habitat protection zone
- 11% marine park general use zone
- 0.11% marine park special purpose zone.

A detailed technical report describes the methods used to derive the information contained in this report. At the time of publication of the *State of the catchments (SOC) 2010* reports, the technical reports were being prepared for public release. When complete, they will be available on the l&I website: www.industry.nsw.gov.au/info/mer.

Note: All data on natural resource condition, pressures and management activity included in this SOC report, as well as the technical report, was collected up to January 2009.

# Map of the catchment



# Condition

### Indicators

**Extent of marine protected areas:** this indicator is more a performance measure than a condition indicator. Marine protected areas, which include marine parks and aquatic reserves, aim to remove or reduce a number of pressures on the marine environment, particularly certain fishing activities. Jervis Bay Marine Park is currently under review and this could result in changes to the extent of some zones within that marine park. Batemans Marine Park was announced in 2005 and established in 2007.

**Algal blooms:** occur naturally in the marine environment, but some species can be harmful. Nutrients promoting their growth come from upwelling and estuarine outputs, both of which are closely related to El Niño weather cycles. Ocean outfalls may also affect local nutrient supplies. Algal blooms were rated on the basis of the 80th percentile of all data analysed from 1998 to 2003. The 80th percentile of chlorophyll data is near or below the ANZECC trigger value (1 µg/L) for Southern Rivers region marine waters.

**Rocky reef biota**: several key species have been identified as indicators of the condition of rocky reef biota:

- large habitat-forming algae
- abundances of sea urchins, abalone and lobsters
- commercial catches of reef fish in demersal fish traps set in coastal waters.

Herbarium data shows that the northern limit of the zone-forming macroalgae, *Durvillaea potatorum*, has retreated southward about 30 nautical miles from near Bermagui to Tathra in the past three decades.

Purple sea urchin abundances, based on published data, show considerable spatial and temporal variability, but overall the trend in abundances in the Southern Rivers region has been relatively constant since 1985.

Abundances of abalone decreased significantly north of Jervis Bay in the 1990s due to disease and overfishing. Stocks from Jervis Bay to Eden are still under considerable pressure from fishing, while

south of Eden, abalone numbers are larger and under less pressure. The overall rating for abalone in the Southern Rivers region is poor.

Averaged across 24 species of reef fish, catch rates in demersal traps have remained relatively stable over the past 10 years. Catches of some species have gone up while others have declined. Fishery-independent estimates of lobster abundance have remained unchanged.

An overall condition assessment for rocky reef biota has not been made as there is no good baseline or referential condition available. Similarly, no separate condition assessment is possible for the status of some of the key species – macroalgae, sea urchins and reef fish. A new sampling program, which started in 2009 is attempting to determine relative condition of intertidal and subtidal habitats based largely on macroalgae.

**Beachwatch:** this indicator measures the presence of two types of bacteria, *faecal coliforms* and *enterococci*, which indicate sewage contamination and the possible presence of waterborne pathogens that pose significant risk to human health. The Beachwatch indicator was rated very good because most beaches consistently pass the guidelines, generally have excellent water quality and are affected by few sources of sewage contamination. Beaches that pass the guidelines 90 per cent of the time generally have good water quality, but they can still be affected by intermittent sources of pollution, generally related to rainfall. There are 59 Beachwatch sites in the Southern Rivers region, of which 42 are located on ocean beaches. The other sites are located in harbours and estuaries.

Due to the greatly divergent nature of the indicators currently used to assess the marine environment and the lack of reliable reference datasets for many of these indicators, it has not been possible to quantitatively formulate a single condition index. A qualitative assessment of all available data, however, suggests that there has been no decline in the overall condition of the marine waters and ecosystems in Southern Rivers region or in New South Wales generally.

#### Table 1 Indicator ratings and trends in resource condition for marine waters in the Southern Rivers region

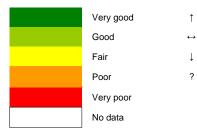
Indicator	SR	Trend	Data confidence	NSW	Trend	Data confidence
Marine protected areas		↑	Н		1	Н
Algal blooms		?	L		?	L
Rocky reef biota		$\leftrightarrow$	М		$\leftrightarrow$	L
Macroalgae		$\leftrightarrow$	М		$\leftrightarrow$	Μ
Eastern rock lobster		$\leftrightarrow$	Н		$\leftrightarrow$	Н
Commercial reef fish		$\leftrightarrow$	Н		$\leftrightarrow$	Н
Purple sea urchin		$\leftrightarrow$	М		$\leftrightarrow$	Μ
Abalone		$\leftrightarrow$	М		$\leftrightarrow$	М
Beachwatch		$\leftrightarrow$	Н		$\leftrightarrow$	Н

Condition

Trend

### Data confidence

н



Improving No change Declining Unknown

High Medium М L Low

\* Trend typically relates to the previous five years.

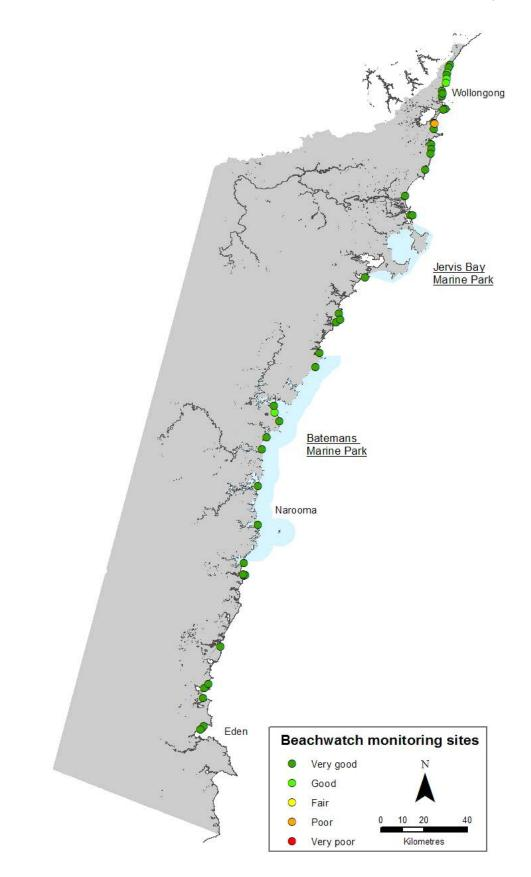


Figure 1 Beachwatch monitoring sites in the Southern Rivers region showing the condition of beaches in the region

## **Pressures**

### Indicators

**Urbanisation** can increase levels of runoff, pollutant inputs into the marine environment, and human modification and use of the shoreline. All of these have a potential impact on the marine environment at a variety of spatial scales. Many coastal areas in the Southern Rivers region are experiencing increased urbanisation.

**Tourism** is a potential source of intermittent pressure for coastal towns in the Southern Rivers region that generally have small populations but which can swell considerably during peak holiday periods.

**Sewage** can have localised impacts on intertidal and subtidal reef species. Levels of sewage discharge are directly related to human population and determine the outcomes of Beachwatch monitoring. As urbanisation and/or tourism increase, growth in sewage load can be expected.

**Estuarine output** relates to the levels of sediments, nutrient, pollutant and fresh water discharges into the ocean. The Southern Rivers region has 102 estuaries discharging into marine waters. This discharge currently contributes approximately 60,552 tonnes of sediment, 255 tonnes of phosphorus and 2560 tonnes of nitrogen annually. The greatest contributors since pre-European times are the Shoalhaven and Bega rivers; these rivers have also contributed most to changes in loads since European settlement.

**Fishing** has a direct impact on lobsters and finfish, and there is evidence of indirect effects such as an increase in sea urchin abundance and associated loss of macroalgae. Both commercial and recreational fishing have been considered. It is likely that fishing pressure on rocky reefs in the Southern Rivers region has decreased since 2007 as a result of the establishment of the Batemans Marine Park.

**Disease** refers to any disease or parasite that may reduce the numbers of key marine organisms. The *Perkinsus* parasite has been one contributor to the decline of abalone stocks, but this effect has been less dramatic in the Southern Rivers region waters compared with waters further north.

**Wave impact** will be affected by climate change, with an increase in wave energy likely to have direct impacts on intertidal and shallow subtidal reef habitats. There is no evidence of any such impact currently affecting the coastline in the Southern Rivers region.

**Sea temperature** is predicted to increase slowly due to climate change and this might cause species boundaries to shift southward over time. There is no data available to assess whether any such impacts currently affect coastal species in the Southern Rivers region.

**Rainfall** can significantly affect levels of *faecal coliforms* entering the marine environment from sewerage systems and also influence algal blooms. There is no evidence of any such impact currently affecting the coastline in the Southern Rivers region.

Indicator	Urbanisation	Tourism	Sewage	Estuarine output	Fishing	Disease	Wave impact	Sea temperature	Rainfall
Algal blooms	$\leftrightarrow$	-	?	?	-	-	-	?	?
Rocky reef biota	↓	?	?	?	-	-	?	↓	-
Macroalgae	Ļ	?	?	?	-	-	?	Ļ	-
Eastern rock lobster	-	-	-	-	$\leftrightarrow$	-	-	-	-
Commercial reef fish	-	-	-	-	$\leftrightarrow$	-	-	-	-
Purple sea urchin	?	?	?	?	?	?	?	?	?
Abalone	-	-	-	-	1	Ļ	-	-	-
Beachwatch	Ļ	Ļ	Ļ	Ļ	-	-	-	-	$\downarrow$

# Table 2Qualitative trends in the impact of pressures on resource condition indicators in the<br/>Southern Rivers region

### Trend

↑	Improve
$\leftrightarrow$	No change
$\downarrow$	Decline
?	Unknown
-	Not related

It has not been possible to formulate scores for the pressures on marine waters and ecosystems. Rather, the above table indicates which condition indicators are likely to be affected by which pressures and, where possible, the likely directional nature of that impact. Spatial and temporal scales of trend estimation vary relative to the different indicators.

# **Management activity**

### State level

The marine waters target is being addressed at the state level by:

• reviewing the extent of aquatic reserves and marine protected areas

State of the catchments 2010

- working with the Australian Government on management agreements for the complementary management of State and Australian waters
- providing information to the coastal councils and catchment management authorities (CMAs) who are working on minimising discharge from sewage treatment plants and diffuse sources to reduce nutrient inputs from coastal catchments reaching the ocean via estuaries
- providing regular assessments of the status of harvested fish species in NSW waters and revising fisheries management strategies in response to species assessed as being overfished
- working with the commercial and recreational fishing sectors to design fishing gear that reduces by-catch and minimises environmental impacts
- using swath acoustics to progressively map the extent of reef habitats in NSW coastal waters
- collating all available information on marine sediments, oceanographic features and selected groups of marine biodiversity to inform the management of NSW coastal waters
- monitoring the movement patterns of endangered grey nurse sharks and other key fish species using a coast-wide array of acoustic listening stations
- the introduction of the NSW Marine Water Quality Objectives (WQOs) to complete the suite of WQOs for all NSW surface waters.

### **Regional level**

At the regional level, the Southern Rivers CMA is undertaking the following activities in relation to the marine theme:

- monitoring of inshore reefs at Batemans Marine Park
- work on seaweeds in Jervis Bay
- installing seagrass-friendly moorings in Jervis Bay
- seabed mapping in Twofold Bay
- the SEACAMS project, by deploying further acoustic listening stations along the NSW south coast to track movement of various fish species.

# **Further reading**

### Extent of marine protected areas indicator

Breen DA, Avery RP & Otway NM 2005, Broadscale Biodiversity Assessment of Marine Protected Areas in the Batemans Shelf and Twofold Shelf Marine Bioregions, Final report for the NSW Marine Park Authority.

Marine Parks Authority 2008, Natural Values of the Jervis Bay Marine Park, Department of Environment and Climate Change, NSW.

### Algal blooms indicator

Ajani P, Hallegraeff G & Pritchard T 2001, Historic overview of algal blooms in marine and estuarine waters of New South Wales, Australia, *Proceedings of the Linnean Society of New South Wales* 123: 1-22.

- ANZECC & ARMCANZ 2000, Australian and New Zealand guidelines for fresh and marine water quality, Australian and New Zealand Environment and Conservation Council & Agriculture and Resource Management Council of Australia and New Zealand, Canberra, available at www.mincos.gov.au/ publications/australian\_and\_new\_zealand\_guidelines\_for\_fresh\_and\_marine\_water\_quality.
- Hallegraeff G & Reid D 1986, Phytoplankton species successions and their hydrological environment at a coastal station off Sydney, *Australian Journal of Marine and Freshwater Research* 37: 361-377.
- Pritchard T, Lee R, Ajani P, Rendell P, Black K & Koop K 2003, Phytoplankton responses to nutrient sources in coastal waters off southeastern Australia, *Aquatic Ecosystem Health and Management* 6(2): 105-117.

### Rocky reef biota indicator

- Scandol J, Rowling K & Graham K 2008, Status of Fisheries Resources in NSW 2006/07, NSW Department of Primary Industries, Cronulla.
- Underwood AJ, Chapman MG, Cole VJ & Palomo MG 2008, Numbers and density of species as measures of biodiversity on rocky shores along the coast of New South Wales, *Journal of Experimental Marine Biology and Ecology* 366: 175-183.
- Underwood AJ & Kennelly SJ 1990, Ecology of marine algae on rocky shores and subtidal reefs in temperate Australia, *Hydrobiologia* 192: 3-20.

### **Beachwatch indicator**

- Department of Environment and Climate Change 2008, *Beachwatch and Harbourwatch Program State of the Beaches 2007–2008*, Sydney.
- Department of Environment and Climate Change 2008, *Beachwatch Partnership Program State of the Beaches* 2007–2008, Sydney.
- Department of Environment and Conservation NSW 2004, *Monitoring and Reporting Coastal Recreational Water Quality*, Information Package and Field Manual, Sydney.
- National Health and Medical Research Council 1990, *Australian Guidelines for Recreational Use of Water*, Australian Government Publishing Service, Canberra.

State of the catchments 2010

Published by: Department of Environment, Climate Change and Water NSW, 59–61 Goulburn Street. PO Box A290, Sydney South 1232. Ph: (02) 9995 5000 (switchboard). Ph: 131 555 (environment information and publications requests). Ph: 1300 361 967 (national parks, climate change and energy efficiency information and publications requests). Fax: (02) 9995 5999. TTY: (02) 9211 4723. Email: info@environment.nsw.gov.au Website: www.environment.nsw.gov.au DECCW 2010/601 ISBN 978 174232 863 8 November 2010 Cover photo: David Harasti /DECCW – 'sea urchin'