

This strategy is a relevant Plan under Section 38 (4) and Section 44 (3) of Rural Fires Act 1997. The NSW National Parks and Wildlife Service is part of the Office of Environment & Heritage.

> Published by the Office of Environment & Heritage (NSW), 2012. Contact: NPWS Northern Plains Region PO Box 72 Narrabri NSW 2390. Ph 02 6792 7300

- Hunter, JT (2006) Vegetation and floristics of Boronga, Boomi and Boomi West Nature Reserves. Report to NSW

minimum interval.

Communications Information					
Service	Channel	Location and Comments			
NPWS VHF	17	Fireground simplex only			
RFS	P052	Mungindi			
UHF - CB		Small fires - Channel 21     Large fires - determined by IMT			
Aviation	127.4	CTAF – Boomi, Moree (85 km)			
Cellphone		Telstra 3G coverage variable     Tower at Boomi			

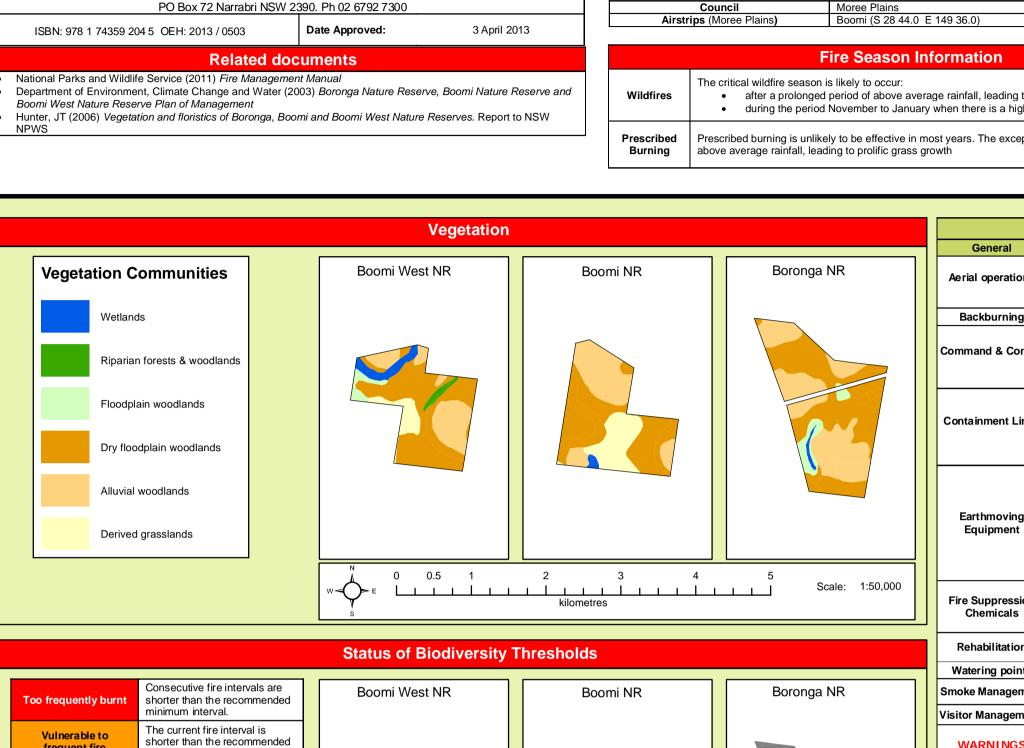
Contact Information				
Agency	Position / Location P			
National Parks	Duty Officer (24 hour)	6792 4680		
& Wildlife Service	Narrabri Office (bus. hours)	6792 7300		
NSW RFS Namoi-Gwydir Zone	Zone Manager	0427 101 124		
	Duty Officer	6792 3667		
RFS Rural Fire Brigades	Boomi – Steve Bryan	6753 5103		
NSW Fire Brigade	Newcastle	4929 7177		
Emergency Services	Police, Fire, Ambulance	000		
SES		13 2500		
Police	Boomi	6753 5244		
Council	Moree Plains	6757 3222		
Airstrips (Moree Plains)	Boomi (S 28 44.0 E 149 36.0)	6757 3260		

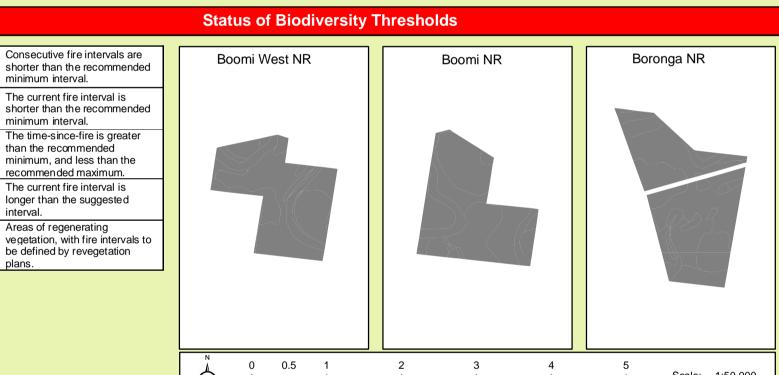
Kunopia	•
Caloona Boomi Road  Boomi NR  Boomi West NR  Boronga N	JR
Boonal 80 80 80 80 80 80 80 80 80 80 80 80 80	km
 s s	

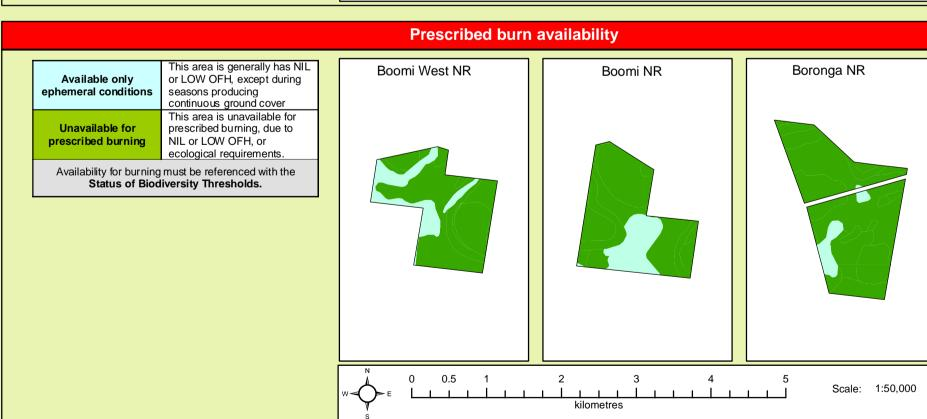
Boonangar Crossing

	File Season information				
3	The critical wildfire season is likely to occur:				
Prescribed burning is unlikely to be effective in most years. The exception will be after a prolonged period above average rainfall, leading to prolific grass growth					

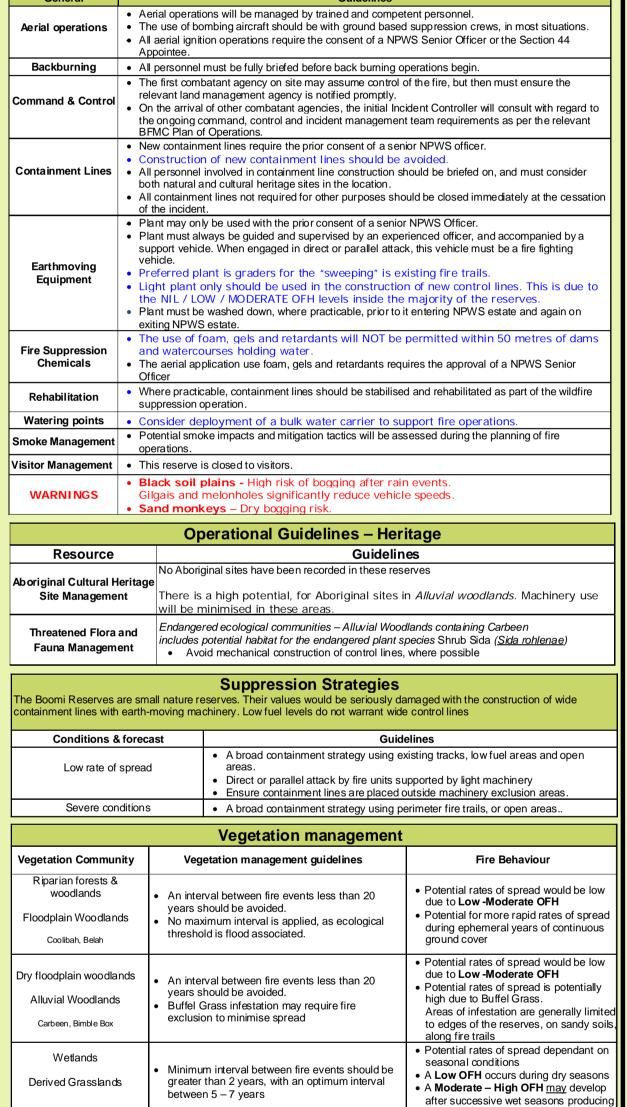
	Map Details	
<b>Datum:</b> Geocentric	Data: Spot5 2004/5 Satellite image.	
Datum of Australia	Topographic Map: LPI_NAME	
1994 GDA 94	BOOMN, BOOMI 8840N 1:50000	
<b>Projection:</b> Map	DOLGS, DOLGELLY 8840S 1:5000	
Grid Australia Zone	Scale: Noted scales are true when	
55	printed on A1 size paper	







	S							
Bushfire Risk Management Strategies								
The objective of this zone is to conserve biodiversity and protect cultural heritage by applying biodiversity thresholds	Boomi West NR	Boomi NR	Boronga NR					
	W = 0 0.5 1	2 3 4 	5 Scale: 1:50,000					



OFH - Overall fuel hazard - A rating system that measures leaf litter, grasses, shrubs, bark type and bark condition. Consists

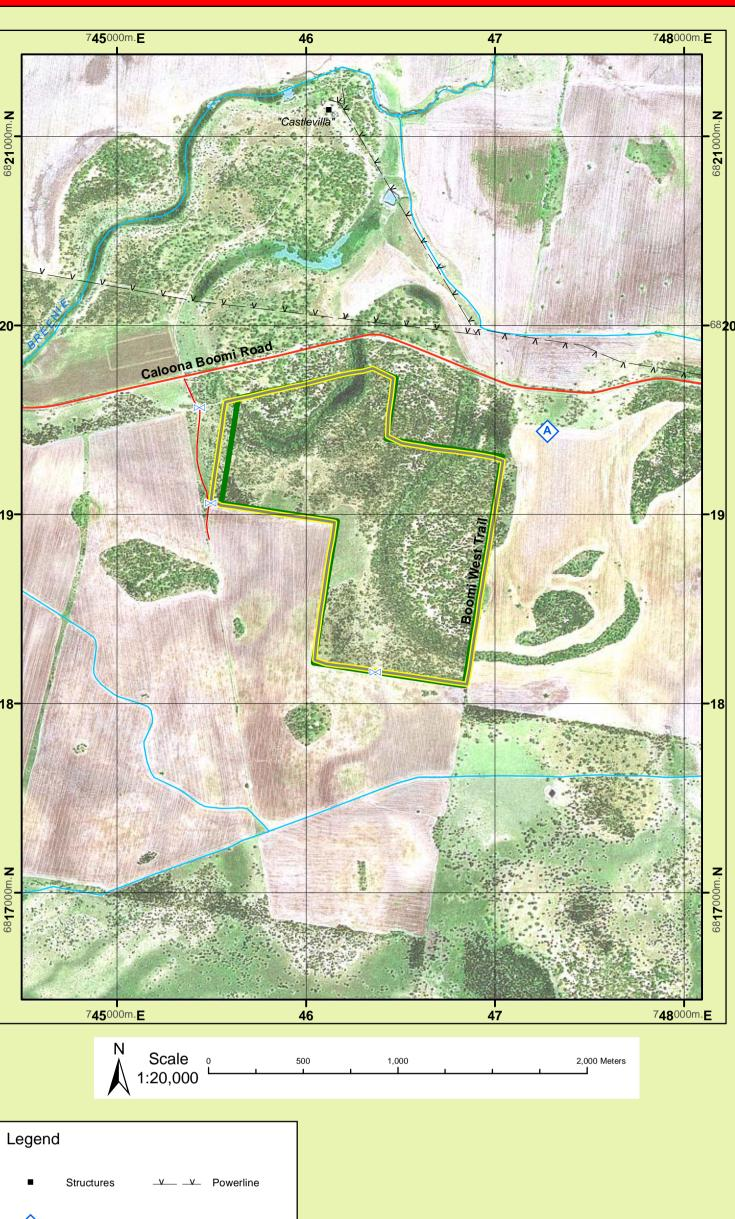
Mapping based on: NFRPC (2004). Vegetation Communities of the Northern Floodplains, Western New South Wales. Northern Floodplains

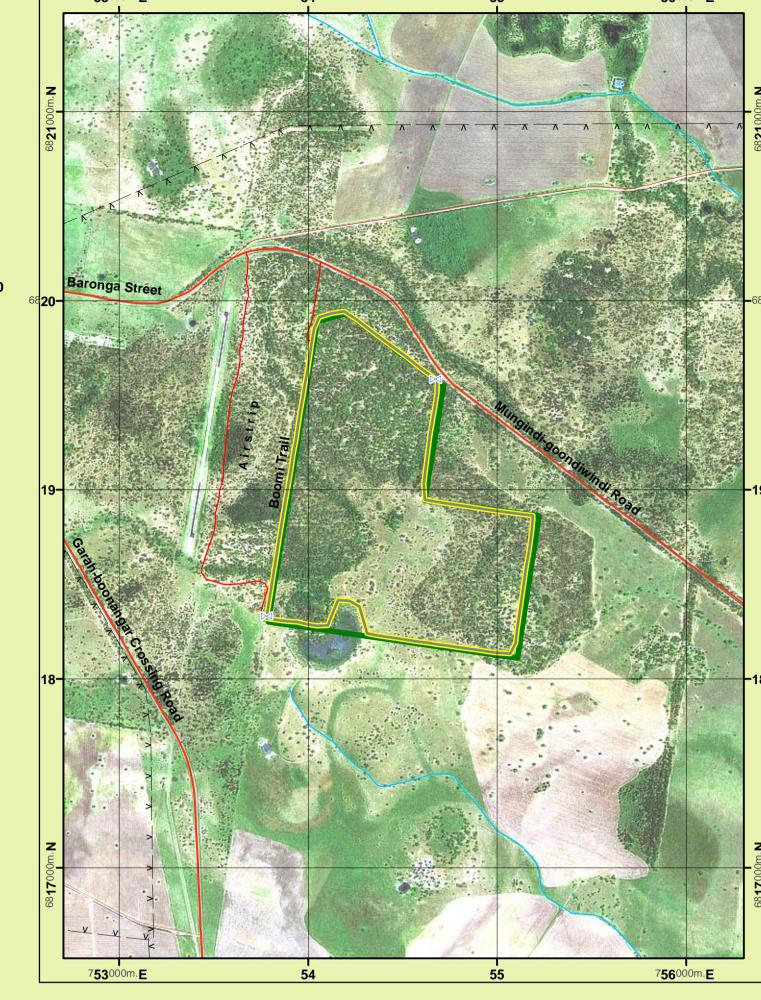
Regional Planning Committee, Walgett. NOTE: Some editing has occurred based on field observation and air photo interpretation

of ratings for surface fuel, near-surface fuel, elevated fuel and bark.

continuous cover

**Operational Guidelines** 





**Incident Map** 



