

SBN 978 1 76039 580 3 OEH 20160686





Cumberland Plain Woodland Endangered Ecological Community Information, February 2004 Cumberland Plain Recovery Plan, 2011 Fire Sea

Community Information, February 2004

Related Documents

• National Parks and Wildlife Service Fire Management

Shale Sandstone Transitional Forest Endangered

Ecological Community Information, February 2004

Moist Shale Woodland Forest Endangered Ecological

Manual, 2015-16

Burning

son Information	
e statutory wildfire season occurs ween 1 st October and 31 st March. s may be extended if weather	
ditions lead to increased fire danger side of this period.	L
scribed burning in this area is mally undertaken in Spring through to umn.	L

SES		Emergeno	су		000
		Western Sydney Region		8811 7700	
Police		Emergency		000	
		Penrith		4721 9444	
		Blacktown			9671 9199
Ambulance		Emergency		000	
		Western Sydney and Nepean Blue		4731 2167	
		Mountains Sector		(fax) 4731 450	
Hospital		Nepean			4734 2000
		Hawkesbu	ury District Health Service		4560 5555
Local Aboriginal Land Council		Deerubbin LALC		4724 5600	
Council		Penrith Co	ouncil		4732 7777
		Blacktown Council		9839 6000	
		24 Hours		1300 133 491	
Communications Information					
Service	Channel		Location	and Com	ments
	134 Mulgoa				

Contact Information

NSW National Parks

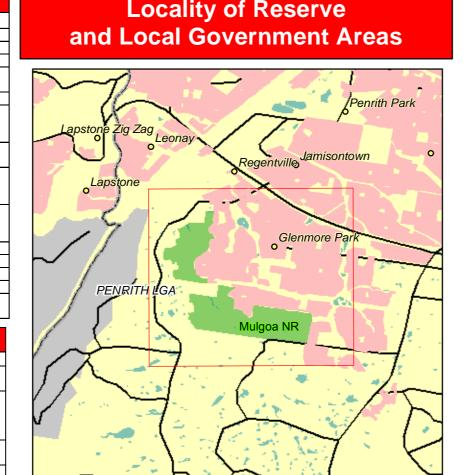
& Wildlife Service

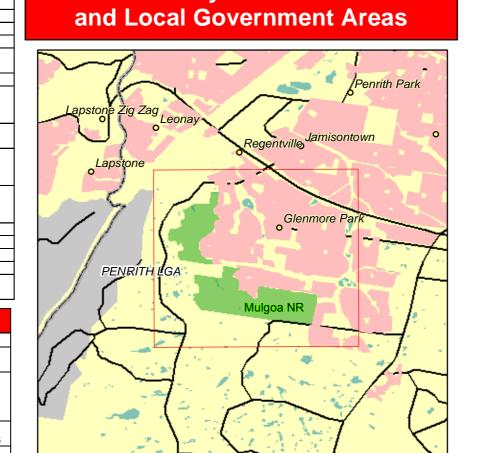
Cumberland Zone

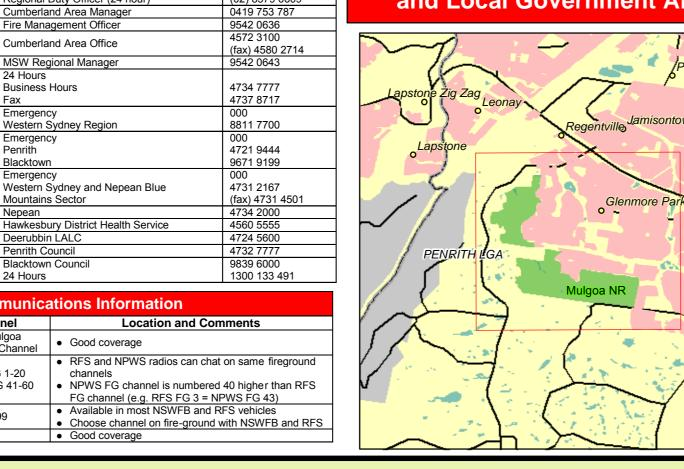
NSW Rural Fire Service

Position / Location

	24 Hours	1300 133 491			
Communications Information					
Service	Channel	Location and Comments			
NPWS - VHF	134 Mulgoa 130 Vote Channel	Good coverage			
NPWS/RFS - VHF	RFS FG 1-20 NPWS FG 41-60	 RFS and NPWS radios can chat on same fireground channels NPWS FG channel is numbered 40 higher than RFS FG channel (e.g. RFS FG 3 = NPWS FG 43) 			
UHF - CB	1 - 99	Available in most NSWFB and RFS vehicles Choose channel on fire-ground with NSWFB and RFS			
Mobile Phone - GSM	-	Good coverage			
·	·				







	NSW			
	nationalparks.nsw.gov.au			
Ma	ap Details			
Patum: Geocentric Datum of Australia (ADA) 1994 Projection: Map Grid (MGZ) Zone 56	Aerial Photography: public_NSW_Imagery - © Land and Property Information 2015 1:25k Topographic Map: Penrith 9030-3-N			
Vegetation Vegetation				
	2 83 000m. E			
Vegetation Map Legen	d Z			

